



2022-1356 Officer Involved Critical Incident - 1659 S. Main Street, Akron, Ohio 44301

Investigative Activity:	Geolocation Analysis
Activity Date:	January 15, 2023
Authoring Agent:	Special Agent Cory Momchilov #64

On July 8, 2022, Ohio Bureau of Criminal Investigation (BCI) Special Agent (SA) Matthew Armstrong (Armstrong) executed a search warrant to T-Mobile for Jayland Walker's (Walker) cellular phone records, including location date.

Also on July 8, 2022, SA Armstrong executed a search warrant to Google for account and location detail records related to Jayland Walker's Google account.

On July 14, 2022, SA Armstrong received the requested results from T-Mobile.

On July 26, 2022, SA Armstrong requested that the Ohio BCI Criminal Intelligence Unit (CIU) map out Walker's location using the T-Mobile records throughout the day of June 26, 2022, and leading up to the shooting incident. On July 26, 2022, CIU was provided a copy of the T-Mobile records.

On January 13, 2023, SA Momchilov was advised that the Geolocation Records Analysis report was completed and uploaded into Matrix.

The Geolocation Records Analysis were from June 25, 2022-12:02:05 AM, through June 27, 2022-12:59:57 AM.

SA Momchilov reviewed the Geolocation Records Analysis.

The reader of this Investigative Report is encouraged to review the "Geolocation Records Analysis-J. WALKER" before reading this report further. The Geolocation Records Analysis Report is attached to this Investigative Report.

## Conclusion

### June 26, 2022 10:06:15 PM through June 27, 2022, 12:36:33 AM

On June 26, 2022, between 10:06:15 PM and 10:08:25 PM, approximately two and a half hours prior to the shooting, Walker's device is observed leaving his residence. For the next approximately two and a half hours, Walker's device appears to travel throughout the area of the Akron-Canton airport, New Franklin and Akron. During this time, Walker does not receive or send any text messages or chats. Walker does not make any phone calls and only receives one phone call. The phone call was from his mother, Pamela Walker, at 10:29:29 PM, and the duration of the call was 2 minutes and 57 seconds.

This document is the property of the Ohio Bureau of Criminal Investigation and is confidential in nature. Neither the document nor its contents are to be disseminated outside your agency except as provided by law - a statute, an administrative rule, or any rule of procedure.

Page 1 of 8



BC1

2022-1356 Officer Involved Critical Incident - 1659 S. Main Street, Akron, Ohio 44301

At this time, Uber Eats and DoorDash records indicated that Walker was not working and that the last deliveries made by Walker were: DoorDash-June 24, 2022, at 5:21 PM, Uber Eats-June 25, 2022, at 5:52 PM.

Investigators examined Walker's phone and could not locate any other applications that would suggest that Walker was conducting any other type of delivery service or employment. Also, during the two and a half hours, Walker's device does not appear to stay in one area for any substantial period of time. On several occasions, Walker's device is observed in the same area at different times.

For example at 11:12:00 PM, Walker's device is located in the area of 3778 Manchester Road. At 11:22:29 PM, approximately 10 minutes and 29 seconds later, Walker's device is once again in the area of 3778 Manchester Road (Figure 1).



Figure 1

This document is the property of the Ohio Bureau of Criminal Investigation and is confidential in nature. Neither the document nor its contents are to be disseminated outside your agency except as provided by law - a statute, an administrative rule, or any rule of procedure.

Page **2** of **8** 

Supervisor Approval: SAS Jon Lieber #50

1/25/2023 12:49 PM



Akron, Ohio

2022-1356 Officer Involved Critical Incident - 1659 S. Main Street, Akron, Ohio 44301

Another example, at 10:42:38 PM, Walker's device is located in the area of 14 West Bartges Street. At 11:55:17 PM, Walker's device is once again in the area of 14 West Bartges Street (Figure 2).



Figure 2

In reviewing the Geolocation Analysis Report, it appears that Walker's device is traveling aimlessly with no set destination. There are also two unusual instances that may possibly suggest that Walker was attempting to seek out law enforcement.

1.

### New Franklin Vehicle Pursuit

On June 26, 2022, at approxomately 2:30 AM, Jayland Walker's vehicle was involved in a pursuit with the New Franklin Police Department. During that time, Walker's device was in the area of his residence. Based upon a statement obtained from New Franklin Officer Robert

This document is the property of the Ohio Bureau of Criminal Investigation and is confidential in nature. Neither the document nor its contents are to be disseminated outside your agency except as provided by law - a statute, an administrative rule, or any rule of procedure.

Page **3** of **8** 

1/25/2023 12:49 PM

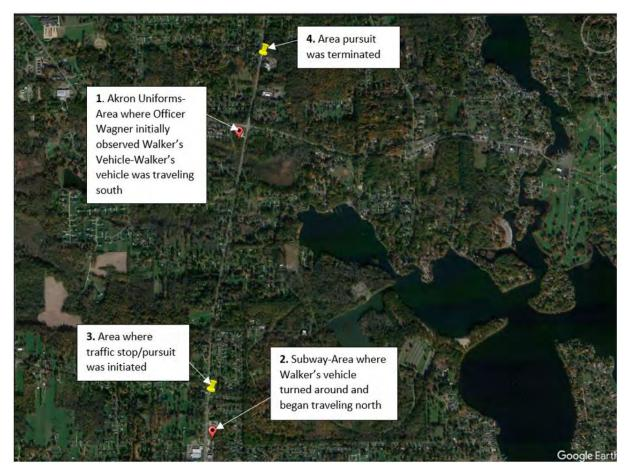


2022-1356



Officer Involved Critical Incident - 1659 S. Main Street, Akron, Ohio 44301

Wagner (Wagner), Officer Wagner was sitting stationary at Akron Uniforms, located at 4410 Manchester Road, when he observed Walker's vehicle. Officer Wagner stated that he decided that he was going to conduct a traffic stop on that vehicle for an equipment violation. Officer Wagner pulled out and began traveling southbound on State Route 93; by the time Officer Wagner pulled onto the roadway, another vehicle was traveling between him and the vehicle that he intended to pull over. Officer Wagner continued to follow the vehicles, when he observed the vehicle that he intended to pull over pull into Subway located at 5105 Manchester Road. The vehicle then turned around and re-entered the roadway, now traveling northbound on State Route 93. Officer Wagner stated he turned around in the carwash parking lot and got behind the vehicle. Officer Wagner then turned on his overhead lights. Based upon Officer Wagner's statement, radio traffic and dispatch records, the below map (Figure 3) illustrates Officer Wagner's stationary position at Akron Uniforms, the area where Walker's vehicle turned around and the pursuit route.



This document is the property of the Ohio Bureau of Criminal Investigation and is confidential in nature. Neither the document nor its contents are to be disseminated outside your agency except as provided by law - a statute, an administrative rule, or any rule of procedure.

Page 4 of 8

Supervisor Approval: SAS Jon Lieber #50

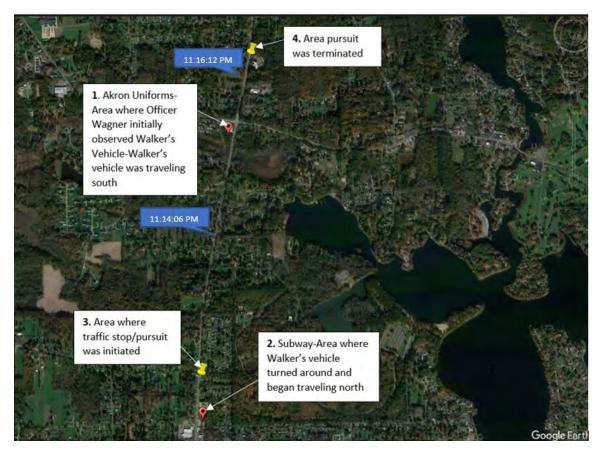


2022-1356 Officer Involved Critical Incident - 1659 S. Main Street, Akron, Ohio 44301



### Figure 3

Investigators are aware of the possibility that Walker loaned his vehicle to another individual and that Walker may not have been the driver during the June 26, 2022 pursuit with New Franklin Police. Investigators attempted to interview every individual on Walker's phone contacts list. No individual interviewed advised that they borrowed Walker's vehicle. No other individuals came forward and advised that they borrowed Walker's vehicle. Also, in reviewing all the available information and records, such as text messages, chats and phone logs, investigators could not locate any indication that an individual borrowed Walker's vehicle. Furthermore, on June 26, 2022, approximately 1 hour and 15 minutes prior to Walker's incident with the Akron Police Department, Walker's device is located in the area of the New Franklin pursuit that occurred the morning before. The below map (Figure 4) illustrates the time and location of Walker's device in relation to the New Franklin pursuit.



### Figure 4

This document is the property of the Ohio Bureau of Criminal Investigation and is confidential in nature. Neither the document nor its contents are to be disseminated outside your agency except as provided by law - a statute, an administrative rule, or any rule of procedure.

Page 5 of 8

Supervisor Approval: SAS Jon Lieber #50

1/25/2023 12:49 PM



2022-1356



Officer Involved Critical Incident - 1659 S. Main Street, Akron, Ohio 44301

It is bizarre behavior for someone who was involved in a vehicle pursuit to go back to that area in such a short period of time.

2.

Officers **Construction** (**Construction** and **Construction** both advised in their interview that they were in the area of North Howard Avenue and Tallmadge Road when they initially observed Walker's vehicle. Both noted that the vehicle had an equipment violation. When Walker's license plate was ran, the officers noted that the vehicle had been involved in a pursuit on June 26, 2022. Officer **Construction** and Officer **Construction** decided to follow Walker's vehicle until it entered Route 8 southbound from Tallmadge Road. At this point, officers decided not to conduct a traffic stop on Route 8 due to safety concerns with stopping a vehicle on the highway.

Walker's device was

also observed in the area of North Howard Avenue and Tallmadge Road at 12:22:35 AM (Figure 5).



# Figure 5

Officer **Matter** and Officer **Matter** returned back to the area of North Howard Avenue and Tallmadge Road. A short time later, both officers stated that they observed Walker's vehicle back in the location of North Howard Avenue and Tallmadge Road.

This document is the property of the Ohio Bureau of Criminal Investigation and is confidential in nature. Neither the document nor its contents are to be disseminated outside your agency except as provided by law - a statute, an administrative rule, or any rule of procedure.

Page **6** of **8** 

1/25/2023 12:49 PM



2022-1356 Officer Involved Critical Incident - 1659 S. Main Street, Akron, Ohio 44301



This fact is confirmed by Walker's device locations. It appears that when Officer and Officer and Officer and Conficer and

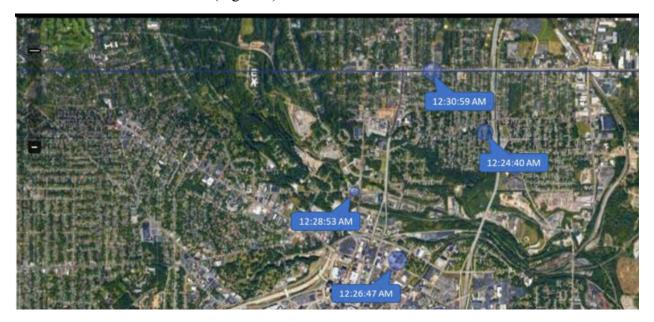


Figure 6

Also, Walker's device is in the area of the Akron Police Department on several occasions in the hours leading up to the shooting (Figure 7).

This document is the property of the Ohio Bureau of Criminal Investigation and is confidential in nature. Neither the document nor its contents are to be disseminated outside your agency except as provided by law - a statute, an administrative rule, or any rule of procedure.



### 2022-1356

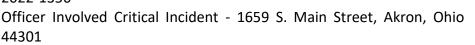




Figure 7

SA Momchilov created a video using Google Earth Pro that illustrates Walker's device locations from June 26, 2022, 10:06:15 PM, through June 27, 2022, 12:36:33 AM. SA Momchilov also incorporated the time and locations of Walker's one phone call, Google location search, New Franklin Police pursuit information and the offline LEADS search. It should be noted that according to The Maps Display Radius field, it reflects an estimated uncertainty value regarding the reported coordinate.

The video created by SA Momchilov was placed onto a CD; the CD was placed into the item section of the physical case file, labeled as Item Q.

This document is the property of the Ohio Bureau of Criminal Investigation and is confidential in nature. Neither the document nor its contents are to be disseminated outside your agency except as provided by law - a statute, an administrative rule, or any rule of procedure.





Ohio Bureau of Criminal Investigation Criminal Intelligence Unit Office 330-659-4600

4055 Highlander Pkwy Richfield, OH 44286 Intel@OhioAGO.gov

# **Geolocation Analysis**

# Officer Involved Critical Incident 1659 S. Main Street, Akron, Ohio 44301 #2022-1356

Report Prepared by: Bill Moskal, Criminal Intelligence Analyst Dana Forney, Criminal Intelligence Supervisor 01/12/2023

# CONFIDENTIAL

For Law Enforcement Use Only

Case Information			
Case Name:	Officer Involved Critical Incident - 1659 S. Main Street, Akron, Ohio 44301		
Case Number:	2022-1356		
Offense Type:	Officer Involved Critical Incident		
Offense Date:	June 27, 2022		
Location:	1659 S. Main Street, Akron, Ohio 44301		
Investigating Agency:	Ohio Bureau of Criminal Investigation		
Contact:	SA Momchilov		
Intelligence Analyst:	Criminal Intelligence Analyst Bill Moskal		
Agency:	Criminal Intelligence Unit, Ohio Bureau of Criminal Investigation		
Records Provided			
Source	Target ID	Number of Records	Date Range
Google	jaylandwalker20@gmail.com	22,470	05/28/2022 - 06/27/2022

Subject Information:		
	<b>Jayland Walker</b> DOB: 07/20/1996 1145 Kohler Ave Akron, OH 44314	

#### Case Synopsis:

Officers with the Akron Police Department were engaged in a vehicle pursuit and the subject reportedly fired a firearm. The subject fled from the vehicle near the E. Wilbeth Rd. entrance to Bridgestone, and Officers engaged in a foot pursuit with the subject. During the pursuit, the subject was reportedly observed reaching towards his waistband. It was reported that eight Akron Police Officers fired their firearms while in the parking lot, striking and killing the subject. Ohio BCI was requested to investigate the Officer Involved Critical Incident. (Information obtained from SA Soroka's Scene Processing Report)

### Analysis Requested:

BCI Special Agent Momchilov requested the analysis of Google location records in order to provide a report displaying location data for the target on June 25-27, 2022. Special Agent Armstrong provided the records for analysis.

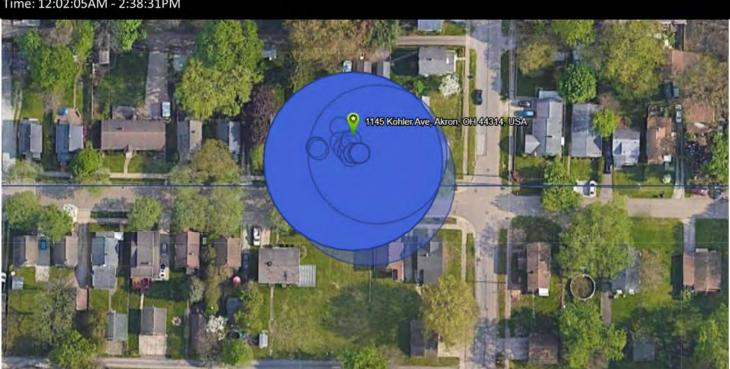
#### Used to Interpret this Analysis:

• Google account data (location data only) provided for jaylandwalker20@gmail.com Please note, records from Google were provided in Coordinated Universal Time (UTC) and were converted to Eastern Daylight Time (EDT) for the purpose of this report (UTC -4).

### **Geolocation Analysis**

According to Google location history for jaylandwalker20@gmail.com - the device locations appear near 1145 Kohler Ave Akron, OH 44314 on June 25, 2022 from 12:02:05AM - 2:38:31PM.

Google ID: jaylandwalker20@gmail.com Date: June 25, 2022 Time: 12:02:05AM - 2:38:31PM



An investigative report summarizing the review of Jayland Walker's Uber account information states that Walker made a total of six deliveries on June 25, 2022. Google location history for jaylandwalker20@gmail.com was reviewed along with the investigative information about Jayland Walker's Uber locations. The Google device activity corresponds with Walker's Uber schedule showing movement away from 1145 Kohler Ave around 2:38PM and traveling around the Akron, Fairlawn, Montrose, and Hudson areas.

Google ID: jaylandwalker20@gmail.com Date: June 25, 2022 Time: 2:38:47PM - 5:54:54PM Uber Records: Detailed GPS Date: June 25, 2022 Time: 2:34:00PM - 5:52:00PM





BCI's investigative report summarizing the review of Jayland Walker's Uber account information additionally states that Walker's last delivery was on June 25, 2022, at 5:52PM. The report references that the Uber account data shows that Walker's delivery location was at Village Way in Hudson, Ohio. Google location records correspond with this information and show the device associated with jaylandwalker20@gmail.com in the area of Village Way in Hudson, Ohio from 5:50:03PM until 5:54:54PM.

Google ID: jaylandwalker20@gmail.com Date: June 25, 2022 Time: 5:50:03PM - 5:54:54PM



At 5:55:05PM, the Google location records associated with jaylandwalker20@gmail.com show movement away from the last Uber delivery location in the area of Village Way and Library St in Hudson. The device travels West and then South on Route 8 until 6:19:11PM when it stops near Highland Square at West Market and Conger Ave.

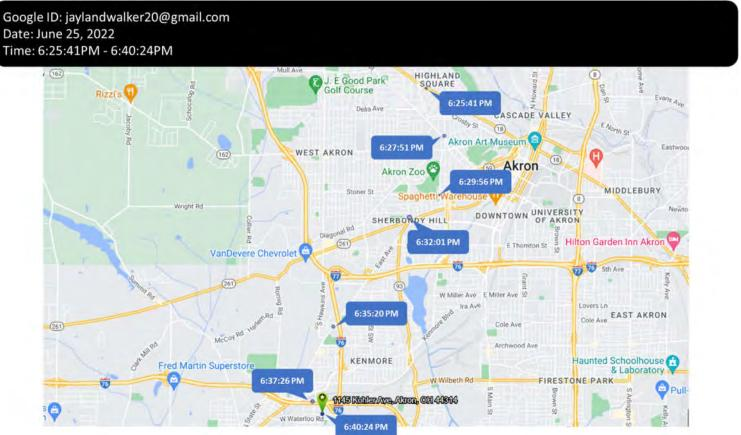
Google ID: jaylandwalker20@gmail.com Date: June 25, 2022 Time: 5:55:05PM - 6:23:31PM Hudson (103) 5:55:05 PM-5:59:57 PM 6:00:07 PM-6:01:44 PM 0 gton Bank Everett 0 6:03:07 PM 6:19:11 PM 6:21:21 PM s portage 0 11 Botzum erling 6:05:56 PM 6:23:31 PM MER 0 s portage path Cuyahoga Falls 0 O airlawn W Market St eatre O 6:08:02 PM Square Night ALDI (261) ALLHAVE Tallmadge l'owe's H 6:10:08 PM

6:13:24 PM

Akron

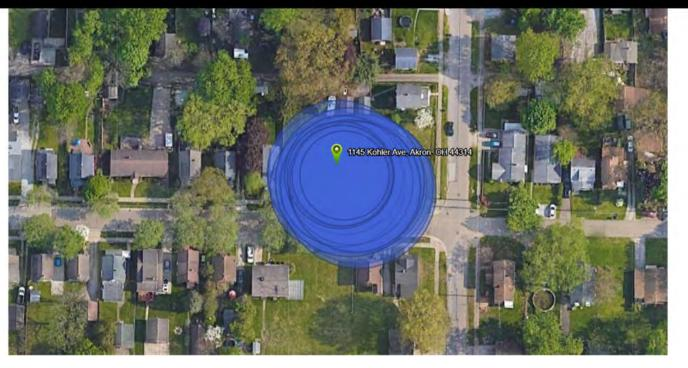
Map data © 2023 Go Page 884

At 6:25:41PM the Google location records travel away from Highland Square and arrive in the area of 1145 Kohler Ave at 6:40:24PM



Google location history for jaylandwalker20@gmail.com appear near 1145 Kohler Ave Akron, OH the rest of the night on June 25, 2022.

Google ID: jaylandwalker20@gmail.com Date: June 25, 2022 Time: 6:40:24PM - 11:59:53PM



On June 26, 2022, Google location history for jaylandwalker20@gmail.com shows the device location near 1145 Kohler Ave Akron, OH 44314 from 12:03:23AM - 1:32:39PM.

Google ID: jaylandwalker20@gmail.com Date: June 26, 2022 Time: 12:03:23AM - 1:32:39PM



Google location history for jaylandwalker20@gmail.com shows the following movement from 1:34:49PM - 2:13:53 PM. From 1:43:17PM – 2:13:53PM, the device appears to stay around the area of Packard Dr, Cadillac Blvd and Peerless Ave. No specific address could be inferred based on the accuracy of the data (pictured below), however, the subject's relative, Betty Addie, lives at 787 Packard Dr.

Google ID: jaylandwalker20@gmail.com Date: June 26, 2022 Time: 1:34:49PM - 2:13:53PM



The following movement occurs between 2:13:53 PM and 3:07:08 PM. The device appears in the area of Bellevue Ave from 2:16:01 PM – 2:22:29 PM. The subject's associate, Shalesa Beasley, resides at 968 Bellevue Ave. The device appears to stay in the area of Valdes Ave, Akron, OH 44320 from 2:28:50 PM - 3:07:08 PM. The subject's relatives, Jada and Pamela Walker, reside at 827 Valdes Ave.

Google ID: jaylandwalker20@gmail.com Date: June 26, 2022 Time: 2:13:53PM - 3:07:08 PM



The device travels south from Valdes Ave at 3:09PM. It appears again in the area of 1145 Kohler Ave, Akron from 3:21:11 PM - 7:35:47 PM.

Google ID: jaylandwalker20@gmail.com Date: June 26, 2022 Time: 3:09:18 PM - 7:35:47 PM



From 7:54:37 PM to 8:05:46 PM, Google location data places the device near Walmart Supercenter at 2887 S Arlington Rd, Akron, OH 44312.

Google ID: jaylandwalker20@gmail.com Date: June 26, 2022 Time: 7:37:55 PM - 8:05:46 PM Walmart Pharmacy 1145 Kohler Ave, Akron, OH 44314, USA 7:46:24 PM SIL ST 7:44:18 PM 7:40:04 PM arkview Rooms Storage Rentals 7:48:29 PM its 54:37 PM 7:52:41 PM 8:05:46 PM Lat: 41.054341 -81 5638

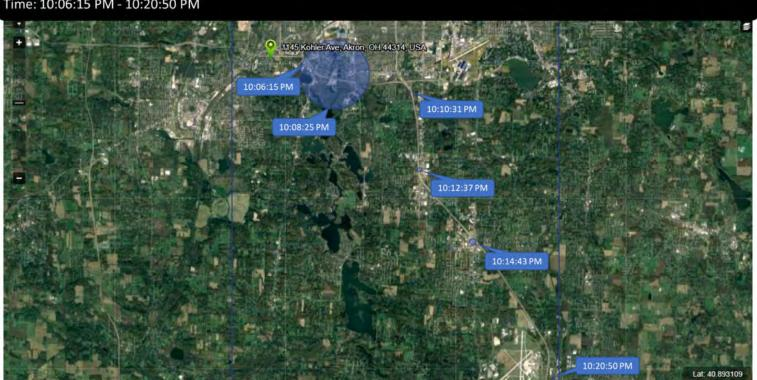
The device appears again in the area of 1145 Kohler Ave, Akron from 8:16:20 PM - 10:04:05 PM.

Google ID: jaylandwalker20@gmail.com Date: June 26, 2022 Time: 8:07:56 PM - 10:04:05 PM



From 10:06:15 PM - 10:26:46 PM the device travels towards the Akron-Canton Airport in North Canton on a route that include I-77S to Lauby Rd/Mt Pleasant Rd.

Google ID: jaylandwalker20@gmail.com Date: June 26, 2022 Time: 10:06:15 PM - 10:20:50 PM

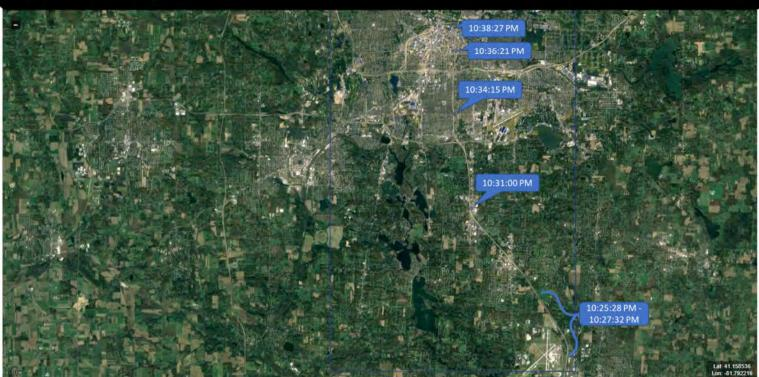


Google ID: jaylandwalker20@gmail.com Date: June 26, 2022 Time: 10:20:50 PM - 10:25:28 PM



The device does not appear to stay in the Lauby Rd/Mt Pleasant Rd area for any prolonged duration and travels back North via I-77 to Akron at 10:27:32 PM.

Google ID: jaylandwalker20@gmail.com Date: June 26, 2022 Time: 10:25:28 PM- 10:38:27 PM



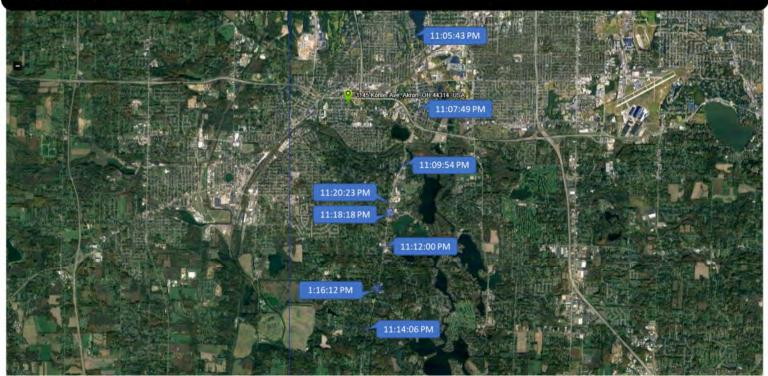
Google location history for jaylandwalker20@gmail.com shows the following movement around Akron from 10:38:27 PM to 11:05:43 PM. The device does not appear to stay in any one area for any duration.

Google ID: jaylandwalker20@gmail.com Date: June 26, 2022 Time: 10:38:27 PM - 11:05:43 PM



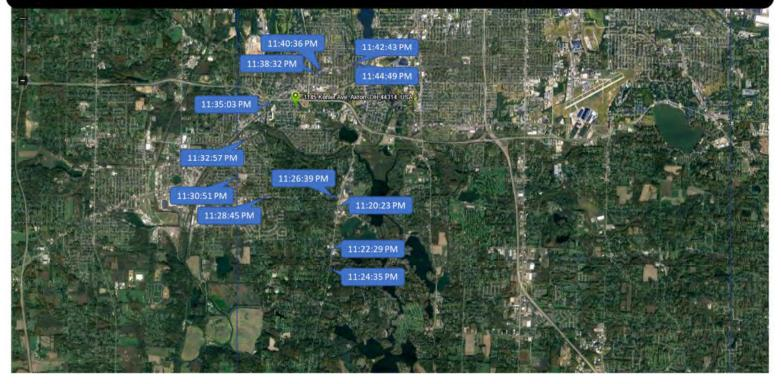
The device appears to move South towards Portage Lakes at 11:05:43 PM. The device does not appear to stay in the area for any substantial time and travels back North via OH-93/Manchester Rd towards Akron at 11:16:12 PM.

Google ID: jaylandwalker20@gmail.com Date: June 26, 2022 Time: 11:05:43 PM - 11:20:23 PM



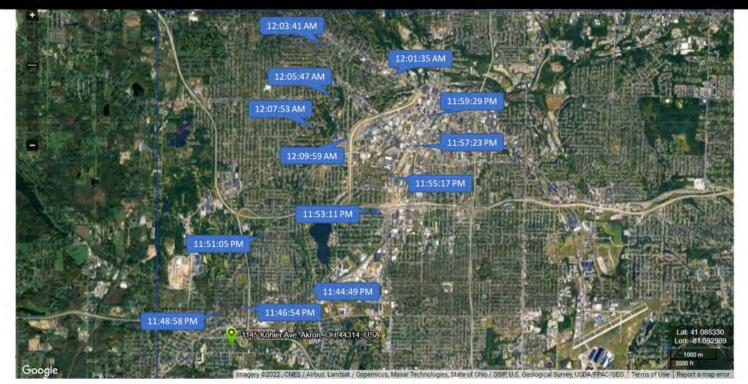
The device travels back towards Portage Lakes at 11:22:29 PM via OH-93/Manchester Rd and then back towards Akron at 11:26:39 PM.

Google ID: jaylandwalker20@gmail.com Date: June 26, 2022 Time: 11:20:23 PM - 11:44:49 PM

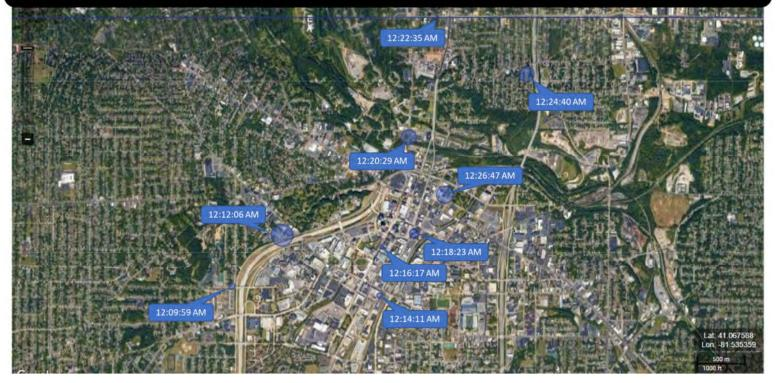


Google location history for jaylandwalker20@gmail.com shows the following movement around Akron through midnight into the 27th. The device does not appear to stay in any one area for any duration.

Google ID: jaylandwalker20@gmail.com Date: June 26-27, 2022 Time: 11:44:49 PM - 12:09:59 AM



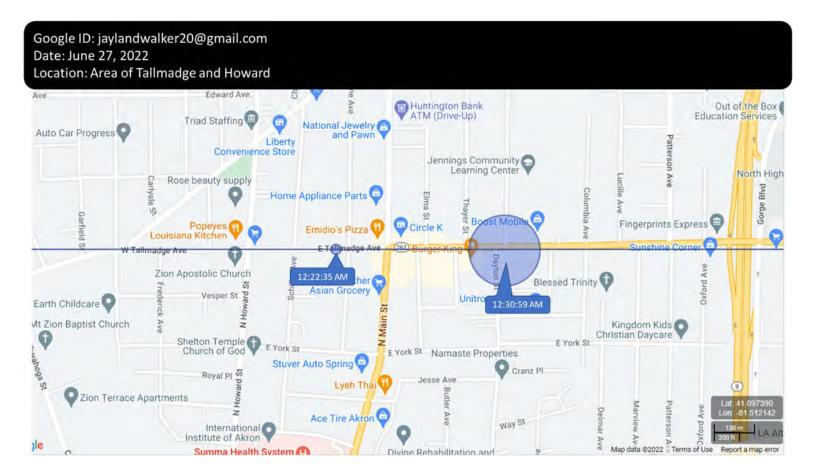
Google ID: jaylandwalker20@gmail.com Date: June 27, 2022 Time: 12:09:59 AM - 12:26:47 AM



Google ID: jaylandwalker20@gmail.com Date: June 27, 2022 Time: 12:24:40 AM - 12:33:05 AM



It is reported that officers initiated pursuit of the subject near Tallmadge Ave and Howard St. The device appears in the area at 12:22:35 AM and back to the area at 12:30:59 AM according to the location data from Google.



The device associated with the jaylandwalker20@gmail.com appears to move South from Tallmadge Ave around 12:30AM. The device travels to the area of Wilbeth Rd and S Main St where it remains until the end of the records.

Google ID: jaylandwalker20@gmail.com Date: June 27, 2022 Time: 12:30:59 AM - 12:59:47 AM

