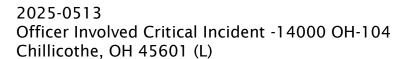


Investigative Report





**Investigative Activity:** Follow up witness contact

**Involves:** Jennifer Hicks and Haley Woods

**Activity Date:** 03/24/2025

Activity Location: Near US 35 and SR 104, Chillicothe, OH

Authoring Agent: SA Aja Chung, #86

### Narrative:

On Monday, March 24, 2025, Ohio Bureau of Criminal Investigation (BCI) Special Agent (SA) Aja Chung (SA Chung) made contact with Jennifer Hicks (Hicks) and Haley Woods (Woods) regarding information to the officer-involved critical incident which took place on Monday, February 17, 2025. The purpose of the follow-up contact was to obtain an exact location of where both witnesses were when they observed the incident. All photographs and GPS screenshots have been uploaded to the case file.

To serve as a point of reference for Hicks and Woods, a full-sized black p	ick-up truck
was parked in the approximate location of where RCSO	cruiser was at
the time of the incident. SA Chung utilized GPS coordinates and other property	
indicators from crime scene photographs for the location of	cruiser.

#### Jennifer Hicks

SA Chung met with Hicks at 14521 SR 104, Chillicothe, OH, at approximately 1130 hours on the above-mentioned activity date. At that location, there was a driveway that lead to Camp Sherman Memorial Park. Hicks showed SA Chung her location when she witnessed the incident. Hicks used road signage and passing vehicles to provide an exact location. (For Hicks' witness statement, please refer to SA Chung's report: 2025-02-20:Interview with Jennifer Hicks.) The follow up contact concluded at 1145 hours.

With that information, SA Chung went to the location she was shown by Hicks, took photographs and documented the GPS coordinates. The photographs and GPS coordinates were taken from the center median of SR 104, facing the Chillicothe Baptist Church driveway. The GPS coordinates were: 39.35563° N, 82.99994° W.



**Investigative Report** 







(Photograph taken from SR 104 facing Chillicothe Baptist Church; Hicks point of view)



**Investigative Report** 

2025-0513 Officer Involved Critical Incident -14000 OH-104 Chillicothe, OH 45601 (L)





(Close-up photograph (zoomed) of black truck frame of reference shown)



Investigative Report

2025-0513 Officer Involved Critical Incident -14000 OH-104 Chillicothe, OH 45601 (L)



### **Haley Woods**

SA Chung met with Woods at 15329 Pleasant Valley Road at approximately 1645 hours on the above-mentioned activity date. Woods showed SA Chung where she was standing when she on the phone with RCSO dispatch and also witnessed the shooting. SA Chung took photographs and documented the GPS coordinates. Woods advised SA Chung that the property owner of 15306 Pleasant Valley Road has since removed and added some items from the property. The property is best described as a personal scrap yard that contained some non-operating vehicles, a skid-steer and other miscellaneous items. The follow up contact concluded at 1700 hours.



(Woods POV from 15306 Pleasant Valley Rd.)



**Investigative Report** 



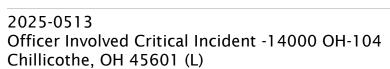
2025-0513 Officer Involved Critical Incident -14000 OH-104 Chillicothe, OH 45601 (L)



(Woods POV with black truck frame of reference shown)



**Investigative Report** 





#### References:

None

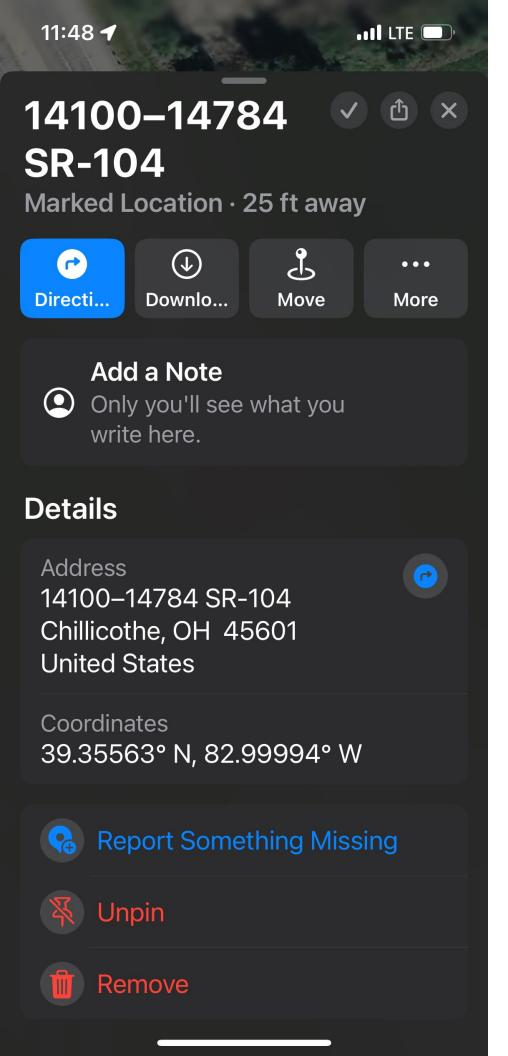
#### **Attachments:**


- 1. Hicks stop3
- 2. Hicks truck circled
- 3. Hicks zoomed final.
- 4. Hicks GPS
- 5. Woods view 2
- 6. Woods truck circled
- 7. Woods truck zoom final.
- 8. Woods GPS






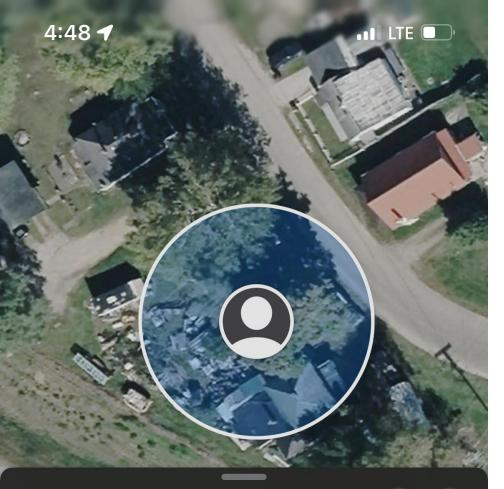












# **My Location**



Near 15306 Pleasant Valley Rd

Mark My Location

More

Details

# Address

15306 Pleasant Valley Rd Chillicothe, OH 45601 United States



Coordinates

39.35329° N, 83.00056° W



Report Something Missing