

### Ohio Attorney General's Office Bureau of Criminal Investigation Investigative Report



2025-0883

Officer Involved Critical Incident – I-75 NB / Mile Marker 14, Evendale, Ohio (Hamilton County) (L)

**Investigative Activity**: Information Provided/Obtained

Involves: Lockland Police Department (O), Evendale Police Department (O),

Glendale Police Department (O), Cincinnati Police Department (O), Hamilton County Sheriff's Office (O), Wyoming Police Department

(O), West Chester Police Department (O)

**Date of Activity:** 03/19/2025

Author: SA David Hornyak, #112

#### Narrative:

On March 19, 2025, Ohio Bureau of Criminal Investigation (BCI) Special Agents made individual requests to non-involved, supporting law enforcement agencies for copies of bodyworn camera (BWC) videos and any incident reports related to the officer-involved critical incident that happened earlier that morning on I-75 near mile marker 14 in the jurisdiction of Evendale. Requests were made to the following agencies who arrived in support: Wyoming, Evendale, Hamilton County Sheriff's Office, West Chester, Sharonville, and Cincinnati (CPD). CPD advised they will require a public records from BCI to release. All other agencies voluntarily agreed to assist BCI and are complying with the request.

Cincinnati PD Assistant Chief Maurice Robinson further advised BCI that only CPD officers Vanessa Stewart and Justin Shields responded to the incident, and as they arrived after the shooting, no CPD incident reports were being created. On April 8, 2025, SA Hornyak also verified with the Hamilton County Sheriff's Office (HCSO) that no incident report had been created by HCSO personnel relating to this incident.

The public records request for the CPD BWC footage has been submitted by BCI and is awaiting fulfillment by CPD.

#### References:

Axon Evidence.com

#### Attachments:

Attachment # 01: Glendale PD Incident Report


Attachment # 02: WCPD 2025-1104

This document is the property of the Ohio Bureau of Criminal Investigation and is confidential in nature. Neither the document nor its contents are to be disseminated outside your agency except as provided by law – a statute, an administrative rule, or any rule of procedure.

Attachment # 03: Wyoming PD incident report Attachment # 04: Sharonville PD incident reports

Attachment # 05: Evendale PD Felonious Assault Report

This document is the property of the Ohio Bureau of Criminal Investigation and is confidential in nature. Neither the document nor its contents are to be disseminated outside your agency except as provided by law – a statute, an administrative rule, or any rule of procedure.





## Glendale Police Department Daily Log Report

Glendale 301 E Sharon Rd Cincinnati, OH 45246 513 771 7645

Print Date: March 22, 2025

Daily Log Number Date		Location		
33362	03/19/2025 02:44 AM	EVENDALE DR & GLENDALE MILFORD RD		
Event Type		Description		
Mutual Aid		Susp Person/Veh (Field Initiat		
Narrative				


#### **Daily Activity Narrative**

ON 3/19/25 AT APPROXIMATELY 0244 HOURS AN EVENDALE OFFICER LOCATED THE CAR FROM AN EARLIER WEST CHESTER PURSUIT ON EVENDALE DRIVE SOUTH. ADVISED I WOULD BACK HIM UP TO CLEAR THE CAR. I SEEN A MALE, BLACK WALKING ON GLENDALE MILFORD ROAD HEADED WEST NEAR IR 75 NORTH. I STOPPED AND TRIED TO TALK TO THE SUBJECT AND HE WENT OVER THE GUARD RAIL AND I GRABBED HIS GREY SWEATSHIRT AND HE BROKE FREE. I ADVISED OVER THE RADIO THAT I WAS IN A FOOT PURSUIT OF A MALE BLACK WEARING A GREY SWEATSHIRT BLACK PANTS RUNNING WEST IN THE WOODS TOWARD IR 75.0THER UNITS RESPONDED AND THE SUBJECT WAS CAUGHT A FEW MINUTES LATER SOUTH OF THE WOODS ON GENERAL ELECTRIC PROPERTY.

EVENDALE ADVISED ALL THE CAR DOORS WERE OPEN AND OTHER SUSPECTS MIGHT BE OUTSTANDING. HAMILTON COUNTY K9 OFFICER RESPONDED TO MY LOCATION AND ASKED ME TO FOLLOW HIM AND CHECK FOR OTHER SUSPECTS.I ADVISED DISPATCH WE WOULD BE CHECKING THE AREA AND STARTED IN THE WOODS AND CREEK BETWEEN AVIATION WAY AND IR 75.

AT APPROXIMATELY 0309 HOURS A LOCKLAND OFFICER ADVISED A MALE WAS WALKING ON NORTH IR 75 AT THE 14 MILE MARKER AND THE K9 AND I WALKED UP AND OVER THE GUARD RAIL. WE TRIED TO FIGURE OUT WHERE THE SUBJECT WAS WALKING IN RELATION TO OUR LOCATION. I HEARD OVER THE RADIO THAT THE SUBJECT HAD SOMETHING IN HIS HANDS AND NOT COMPLYING. AT 0311 HOURS I HEARD OVER THE RADIO TO STEP IT UP AND WE STARTED TO RUN TO HIS LOCATION. I ADVISED OVER THE RADIO THAT WE WERE 100 YARDS NORTH OF HIS LOCATION. I WAS ABOUT 40 YARDS AWAY WHEN I HEARD MULTIPLE SHOTS. I SEEN THE SUBJECT LAYING FACE DOWN AND WALKED UP AND TRIED TO ADMINISTER FIRST AID BY ROLLING HIM OVER ON HIS BACK AND TRYING TO FIND WHERE HIS WOUNDS WERE. I DID NOT SEE ANY BLOOD AND I TRIED TAKING HIS VEST OFF. I DID HEAR THE SUBJECT SIGH AND I ASKED WHERE HE WAS SHOT AT? THE SUBJECT NEVER REPLIED AND I FINALLY WITH HELP OF ARRIVING OFFICERS WAS ABLE TO REMOVE HIS VEST AND CLOTHING. OFFICERS OBSERVED A GUNSHOT WOUND IN THE CHEST AREA AND I WAS HANDED A CHEST SEAL FROM A SHARONVILLE OFFICER. I PLACED THE SEAL ON THE WOUND AND NOTICED THAT THE SUBJECT WAS NOT BREATHING. I STARTED CPR AND THE SUBJECT RESPONDED AND I PAUSED AND THEN HE WENT UNRESPONSIVE AGAIN. I CONTINUED CPR AND THEN A CINCINNATI OFFICER TOOK OVER . I STAYED ONSCENE UNTIL BCI INTERVIEWED ME AND WENT BACK IN SERVICE AT 0610 HOURS.

Officer	Officer Badge
Barnell, Jerry	01





Case 2025001104

Printed on April 2, 2025

#### **Case Comments**

On the listed date and time, the listed vehicle took off from a traffic stop at the listed location.

#### Offense Information

Offense Failure to Comply with Order or Signal of P.O. \_ elude or flee

**Statute** 2921.331B

NIBRS Code 90Z-S - All Other Offenses (Crime Against Society)

Counts

Offense Details Completed

Include In NIBRS Yes Completed Yes

Bias Motivation No Bias/Not Applicable

**Location** Street **Entry Forced** No

#### **Dispatch Information**

**CFS #** CFS250319015

Location PRINCETON GLENDALE RD / PROVIDENT DR, WEST CHESTER, OH 45246

Incident Code TRAFFIC : TRAFFIC STOP Occurred Between 03/19/25 02:25:45 and

#### Reporters

Name Unknown Involvement Initial Reporter

Sex DOB Address

**Report Time** 03/19/25 02:25:45

How Reported From Phone Contact Phone Comments

#### **Other Names**

Name JACKSON, CHARLES, JR

Involvement Suspect Sex Male DOB 7/6/02

Address 4477 COLERAIN AVE

CINCINNATI, OH 45223

Comments

#### **Vehicles**

Involvement Traffic Stop
Plate JGD3144 OH

**Description** 2018 Blue Hyundai Elantra

Owner NDAO, MARY

#### **Call Details**

03/19/2025 02:25:45 - added by Kaylee Schriver TAKING OFF

#### Officer Addenda

#### **CFS Responders**

3K92	169 - Veeneman, Guy	WCPD (Primary)
3P10	252 - Parrett, Dustin	WCPD (Primary)
3P21	320 - Fuller, Logan	WCPD (Primary)
3P22 (Primary)	333 - Oeters, Andrew	WCPD (Primary)

#### Suspect

#### JACKSON, CHARLES, JR

Male, DOB 7/6/02 4477 COLERAIN AVE CINCINNATI, OH 45223 2921.331B - Failure to Comply with Order or Signal of

P.O. \_ elude or flee - Completed

#### **Vehicles**

JGD3144 OH - (Traffic Stop) 2018 Blue Hyundai Elantra Owner MARY NDAO

#### **Names Mentioned in Narratives**

JACKSON, CHARLES JR

Initial

## Initial Narrative By Andrew Oeters, 03/19/25 03:24

On 03/19/25 at 0223 hours, I received a Flock notification of a stolen blue Hyundai Elantra bearing (OH JGD3144) that hit in the area of Union Centre Blvd. and Muhlhauser Rd.

At this time, I was on routine patrol in my marked patrol cruiser in the area of Muhlhauser Rd. and International Blvd. traveling eastbound. At approximately 0224 hours, I observed a blue Hyundai traveling westbound on Muhlhauser Rd. As I was attempting to catch up to the vehicle, it began speeding up and traveling in between the two eastbound lanes. At this time, I was able to confirm the vehicle's license plate matched the stolen vehicle Flock hit. I notified dispatch of my traffic stop as we were approaching westbound Muhlhauser Rd. and SR-747. Right before I initiated the overhead lights of my marked patrol cruiser signaling a traffic stop, the vehicle ran the red light at the intersection of Muhlhauser Rd. and SR-747.

At this time, I notified dispatch that the vehicle was taking off southbound SR-747. I activated my BWC and emergency sirens. As we approached SR-747 and Provident Dr. there was light traffic, speeds were approximately 80 mph. P.O. Fuller entered the pursuit and took over communications. The vehicle continued southbound on SR-747 and entered

275 westbound. It should be noted that at the traffic light to enter onto the 275 westbound entrance ramp the vehicle ran another red light. While on 275 westbound, speeds were approximately 90 mph with light traffic. We continued 275 westbound until the vehicle slowed down to 50 mph and exited the highway at Route 4. The vehicle exited 275 and continued southbound on Route 4. They began to slow down and made a U-turn to enter back onto 275 eastbound from Route 4. While pursuing the vehicle on 275 eastbound, speeds reached approximately 110 mph. The vehicle exited 275 eastbound at the Mosteller Rd. exit and ran another red light. We continued to pursue on Mosteller Rd. passing East Kemper Rd. Speeds were approximately 100 mph.

At this time, Sgt. Parrett terminated the pursuit due to speeds being 100 mph. The pursuit was terminated just south of East Kemper Rd.

After terminating the pursuit, Sharonville PD reinitiated the pursuit at Mosteller Rd. and East Sharon Rd.

It should be noted that during the pursuit traffic was light to none, the roadway was lit, speeds reached approximately 110 mph, and no adverse weather conditions.

Dispatch advised that units in Hamilton County were tracking the suspects from the vehicle after they bailed out of the vehicle. Dispatch provided me with P.O. Schramm from Evandale PD's public service.

At 0300 hours, I public serviced P.O. Schramm from extension 2014. He advised that they had one suspect in custody. The suspect was identified as Charles Jackson Jr. P.O. Schramm advised that Charles stated he was just a passenger in the vehicle. I requested P.O. Schramm to public service me if they get any of the other suspects in custody. It should be noted that the vehicle crashed into a guard rail at South Evendale Dr. and Glendale Milford before the suspects bailed out on foot.

I believe there were at least 3 occupants in the vehicle because I could see a head in the rear window. However, I was not able to see who was driving.

I request this case back for follow-up to make contact with Charles and try to identify who was driving the vehicle.

## Supporting Narrative By Logan Fuller, 03/19/25 03:36

On March 19th, 2025 at 0223 hours FLOCK alerted to a stolen blue 2018 Hyundai Elentra with Ohio registration JGD3144 south bound on Muhlhauser Road at Union Centre Blvd.

I was traveling north bound on SR 747 near Peter Place when Officer Oeters initiated a traffic stop on the stolen vehicle at Muhlhauser and SR 747 at 0225 hours. The vehicle immediately fled south bound on SR 747 from Muhlhauser Road at a high rate speed. I entered the pursuit south bound SR 747/Peter place as the secondary unit and took over communications.

Officer Oeters and I both had our overhead emergency lights and sirens activated. My BWC was activated as well. The pursuit continued south bound on SR 747 at roughly 100 MPH. The vehicle then ran the red light at SR 747 and 275 West with no traffic present. The pursuit then continued onto 275 West. Traffic was light and speeds were roughly 90 MPH on 275 West. The vehicle then took the route 4 exit from 275 west and continued south bound on route 4. The vehicle then made a U- Turn at south bound route 4 and 275 East and entered 275 East from route 4. The pursuit then continued on 275 east with light traffic. Speeds varied between 100-110 MPH. The vehicle then took the Mosteller Road exit from 275 East. At the bottom of the exit ramp, the vehicle ran the red light at Mosteller Road and the 275 East exit ramp with no traffic present. The pursuit continued south bound on Mosteller Road. The pursuit was then terminated south bound on Mosteller Road just south of Kemper Road due to speeds being over 100 MPH.

A short time later, Hamilton County units got into pursuit with the vehicle. Please refer to officer Oeters narrative for details of his communications with Lockland PD.

There were no adverse weather conditions during the pursuit with lighted roadways.

This concludes my involvement in this case.

## Supporting Narrative By Andrew Oeters, 04/01/25 05:06

On 03/31/25, I contacted Evendale PD to see if they had apprehended any of the other occupants of the vehicle.

However, the Officer I spoke to was not able to see that information. She informed me that Det. Trame had been assigned the case. She provided me with his email address.

On 04/01/25, I contacted Det. Trame to see if they had any suspect information.

I request this case back for follow-up.

## **West Chester ECC**

CFS - Command Log

Printed on April 2, 2025

CFS # CFS250319015
Call Taker Kaylee Schriver

Location PRINCETON GLENDALE RD / PROVIDENT DR, WEST CHESTER, OH 45246

**Location Details** 

Primary Incident Code TRAFFIC: TRAFFIC STOP

Priority 1

Primary Disposition REPORT MADE

Beat 2

Zone

Ready For Dispatch Yes

**Call Time** 03/19/25 02:25:45 **Completed Time** 03/19/25 04:17:59

#### Reporters

#### **Unknown (Initial Reporter)**

Sex DOB Address

**Report Time** 03/19/25 02:25:45

How Reported From Phone Contact Phone Comments

#### **Other Names**

#### JACKSON, CHARLES, JR (Suspect)

**Sex** Male **DOB** 7/6/02

Address 4477 COLERAIN AVE CINCINNATI. OH 45223

Comments

#### **Vehicles**

#### JGD3144 OH (Traffic Stop)

**Description** 2018 Blue Hyundai Elantra

Owner NDAO, MARY

#### Responders

3K92 169 - Veeneman, Guy WCPD (Primary)
3P10 252 - Parrett, Dustin WCPD (Primary)
3P21 320 - Fuller, Logan WCPD (Primary)
3P22 (Primary) 333 - Oeters, Andrew WCPD (Primary)

#### **Response Times**

**Assigned** 03/19/25 02:25:45 \* **Enroute** 03/19/25 02:25:45 \*

#### **Staged**

**Arrived** 03/19/25 02:25:45

Backup Requested Backup Arrived

**Leaving** 03/19/25 02:32:27

Arrived At

**Completed** 03/19/25 04:17:59

#### **IR / External Agency Numbers**

2025001104 PO: 333 - Oeters. Andrew

#### Officer Addenda

```
Command Log Filter: All Commands | Details: Hidden | Units: All Units | Revised Entries: Shown
03/19/25 02:25:45 | Schriver, Kaylee | 3P22 | Traffic Stop - TAKING OFF
03/19/25 02:25:51 | Schriver, Kaylee | TRAFFIC LIGHT
03/19/25 02:25:54 | Schriver, Kaylee | 80 MPH
03/19/25 02:25:59 | Schriver, Kaylee | 3P21 | On Scene
03/19/25 02:26:12 | Schriver, Kaylee | COMING UP ON CRESCTVILLE
03/19/25 02:26:17 | Schriver, Kaylee | THRU
03/19/25 02:26:23 | Schriver, Kaylee | SB SPEED 100
03/19/25 02:26:28 | Schriver, Kaylee | APP 275
03/19/25 02:26:39 | Schriver, Kaylee | GOING 275 WB
03/19/25 02:26:41 | Schriver, Kaylee | NO TRAFFIC
03/19/25 02:26:45 | Schriver, Kaylee | SPEED 50
03/19/25 02:27:07 | Schriver, Kaylee | LANE 3
03/19/25 02:27:09 | Schriver, Kaylee | SPEEDS 90
03/19/25 02:27:14 | Schriver, Kaylee | GETTING OFF RT 4
03/19/25 02:27:19 | Rooney, Jordan | HAMILTON CO NOTIFIED
03/19/25 02:27:21 | Schriver, Kaylee | SPEED 70
03/19/25 02:27:36 | Schriver, Kaylee | GREEN TO SB RT 4
03/19/25 02:27:40 | Schriver, Kaylee | 1 VEH AHEAD
03/19/25 02:27:44 | Schriver, Kaylee | SPPEDS 50
03/19/25 02:27:59 | Schriver, Kaylee | UTURN
03/19/25 02:28:10 | Schriver, Kaylee | EB 275 RT 4
03/19/25 02:28:13 | Schriver, Kaylee | 3P22 | Clear Alarms
03/19/25 02:28:16 | Schriver, Kaylee | 3P21 | Clear Alarms
03/19/25 02:28:30 | Schriver, Kaylee | LIGHT TRAFFIC FAR RT LANT SPEEDS 100
03/19/25 02:28:46 | Schriver, Kaylee | SEMI AHEAD PASSING 747 ON 275
03/19/25 02:28:49 | Schriver, Kaylee | SPEEDS 105
03/19/25 02:29:06 | Berg, Deana | OSP NOTIFIED
03/19/25 02:29:07 | Schriver, Kaylee | 10 CAR LENGTHS BEHIND- FAR RT LANE APP 75
03/19/25 02:29:24 | Schriver, Kaylee | CONT EB 275 PAST 75
03/19/25 02:29:28 | Schriver, Kaylee | MM 43/4
03/19/25 02:29:30 | Schriver, Kaylee | NO TRAFFIC
03/19/25 02:29:32 | Schriver, Kaylee | SPEED 110
03/19/25 02:29:42 | Veeneman, Guy | 3K92 | Enroute
03/19/25 02:29:54 | Schriver, Kaylee | FAR RIGHT LANE MOSTELLER
03/19/25 02:29:58 | Schriver, Kaylee | TAKING SB MOSTELLER
03/19/25 02:30:01 | Schriver, Kaylee | NO TRAFFIC
03/19/25 02:30:02 | Rooney, Jordan | HAM CO ATTEMPTING TO GET STICKS AT RT 42
03/19/25 02:30:03 | Schriver, Kaylee | SPEED 50
03/19/25 02:30:14 | Schriver, Kaylee | SB MOSTELLER
03/19/25 02:30:16 | Schriver, Kaylee | BLEW LIGHT
```

```
03/19/25 02:30:20 | Schriver, Kaylee | NO TRAFFIC
03/19/25 02:30:26 | Schriver, Kaylee | CONT SB PASSING KEMPER
03/19/25 02:30:29 | Schriver, Kaylee | DRTY RDS
03/19/25 02:30:34 | Schriver, Kaylee | SPEED 100
03/19/25 02:30:52 | Schriver, Kaylee | TERMINATING SB AT RR TRACKS
03/19/25 02:30:56 | Schriver, Kaylee | VEH CONT SB
03/19/25 02:31:08 | Rooney, Jordan | HAMILTON CO HAS BEEN NOTIFIED OF TERMINATION
03/19/25 02:31:11 | Berg, Deana | OSP UPDATED
03/19/25 02:31:16 | Schriver, Kaylee | CONT AT NORMAL SPEEDS
03/19/25 02:31:25 | Schriver, Kaylee | HAM CO IN PURSUIT
03/19/25 02:31:27 | Schriver, Kaylee | NOT W CHESTER
03/19/25 02:32:27 | Schriver, Kaylee | 3P21 | Change Location (Location: TWP)
03/19/25 02:32:36 | Schriver, Kaylee | 3P22 | Change Location (Location: TWP)
03/19/25 02:35:16 | Schriver, Kaylee | POSS NB 75
03/19/25 02:36:18 | Veeneman, Guy | 3K92 | Available
03/19/25 02:42:15 | Schriver, Kaylee | 3P10 | Dispatch
03/19/25 02:47:01 | Rooney, Jordan | HAM CO ADV EVENDALE OUT WITH VEH
03/19/25 02:47:06 | Rooney, Jordan | GLENDALE MILFORD
03/19/25 02:47:17 | Schriver, Kaylee | HAM CO HAS VEH IN EVENDALE AT GLENDALE MILFORD
03/19/25 02:47:19 | Rooney, Jordan | B/M GRY SWEATSHIRT, BLK SWEATPANTS ON FOOT GOING THROUGH A
CREEK
03/19/25 02:56:09 | Berg, Deana | HAMILTON CO UPDATED: THEY HAVE AT LEAST 2 IN CUSTODY
03/19/25 02:56:21 | Berg, Deana | EVENDALE, GLENDALE, LOCKLAND AND MAYBE ANOTHER AGENCY ARE
OUT THERE
03/19/25 03:59:52 | Fuller, Logan | 3P21 | Available
03/19/25 04:17:25 | Parrett, Dustin | 3P10 | Available
03/19/25 04:17:59 | Oeters, Andrew | 3P22 | Available
```

#### CLQ

Requested At Sent To Status Received At Location Accuracy



Vehicle Card - JGD3144

Printed on April 2, 2025

Plate # JGD3144 Plate Expires 2025 Plate State OH

Plate Type Passenger Vehicle VIN 5NPD74LFXJH347537

Vehicle Year2018Vehicle MakeHyundaiVehicle ModelElantraVehicle StyleSedanVehicle Color 1Blue

Vehicle Color 2 Vehicle Features

Owner MARY NDAO

Owner History

03/19/25 02:25 West Chester ECC CFS #CFS250319015

Traffic Stop; Incident Code TRAFFIC: TRAFFIC STOP

03/19/25 02:25 West Chester Police Case #2025001104

Department

Traffic Stop; Incident Code TRAFFIC: TRAFFIC STOP

Initial Narrative

Printed on April 2, 2025

## Initial Report By Andrew Oeters, 03/19/25 03:24

Case #2025001104 Typed By Andrew Oeters

On 03/19/25 at 0223 hours, I received a Flock notification of a stolen blue Hyundai Elantra bearing (OH JGD3144) that hit in the area of Union Centre Blvd. and Muhlhauser Rd.

At this time, I was on routine patrol in my marked patrol cruiser in the area of Muhlhauser Rd. and International Blvd. traveling eastbound. At approximately 0224 hours, I observed a blue Hyundai traveling westbound on Muhlhauser Rd. As I was attempting to catch up to the vehicle, it began speeding up and traveling in between the two eastbound lanes. At this time, I was able to confirm the vehicle's license plate matched the stolen vehicle Flock hit. I notified dispatch of my traffic stop as we were approaching westbound Muhlhauser Rd. and SR-747. Right before I initiated the overhead lights of my marked patrol cruiser signaling a traffic stop, the vehicle ran the red light at the intersection of Muhlhauser Rd. and SR-747.

At this time, I notified dispatch that the vehicle was taking off southbound SR-747. I activated my BWC and emergency sirens. As we approached SR-747 and Provident Dr. there was light traffic, speeds were approximately 80 mph. P.O. Fuller entered the pursuit and took over communications. The vehicle continued southbound on SR-747 and entered 275 westbound. It should be noted that at the traffic light to enter onto the 275 westbound entrance ramp the vehicle ran another red light. While on 275 westbound, speeds were approximately 90 mph with light traffic. We continued 275 westbound until the vehicle slowed down to 50 mph and exited the highway at Route 4. The vehicle exited 275 and continued southbound on Route 4. They began to slow down and made a U-turn to enter back onto 275 eastbound from Route 4. While pursuing the vehicle on 275 eastbound, speeds reached approximately 110 mph. The vehicle exited 275 eastbound at the Mosteller Rd. exit and ran another red light. We continued to pursue on Mosteller Rd. passing East Kemper Rd. Speeds were approximately 100 mph.

At this time, Sgt. Parrett terminated the pursuit due to speeds being 100 mph. The pursuit was terminated just south of East Kemper Rd.

After terminating the pursuit, Sharonville PD reinitiated the pursuit at Mosteller Rd. and East Sharon Rd.

It should be noted that during the pursuit traffic was light to none, the roadway was lit, speeds reached approximately 110 mph, and no adverse weather conditions.

Dispatch advised that units in Hamilton County were tracking the suspects from the vehicle after they bailed out of the vehicle. Dispatch provided me with P.O. Schramm from Evandale PD's public service.

At 0300 hours, I public serviced P.O. Schramm from extension 2014. He advised that they had one suspect in custody. The suspect was identified as Charles Jackson Jr. P.O. Schramm advised that Charles stated he was just a passenger in the vehicle. I requested P.O. Schramm to public service me if they get any of the other suspects in custody. It should be noted that the vehicle crashed into a guard rail at South Evendale Dr. and Glendale Milford before the suspects bailed out on foot.

I believe there were at least 3 occupants in the vehicle because I could see a head in the rear window. However, I was not able to see who was driving.

I request this case back for follow-up to make contact with Charles and try to identify who was driving the vehicle.

Supporting Narrative

Printed on April 2, 2025

## Supporting Report By Logan Fuller, 03/19/25 03:36

Case #2025001104 Typed By Logan Fuller

On March 19th, 2025 at 0223 hours FLOCK alerted to a stolen blue 2018 Hyundai Elentra with Ohio registration JGD3144 south bound on Muhlhauser Road at Union Centre Blvd.

I was traveling north bound on SR 747 near Peter Place when Officer Oeters initiated a traffic stop on the stolen vehicle at Muhlhauser and SR 747 at 0225 hours. The vehicle immediately fled south bound on SR 747 from Muhlhauser Road at a high rate speed. I entered the pursuit south bound SR 747/Peter place as the secondary unit and took over communications.

Officer Oeters and I both had our overhead emergency lights and sirens activated. My BWC was activated as well. The pursuit continued south bound on SR 747 at roughly 100 MPH. The vehicle then ran the red light at SR 747 and 275 West with no traffic present. The pursuit then continued onto 275 West. Traffic was light and speeds were roughly 90 MPH on 275 West. The vehicle then took the route 4 exit from 275 west and continued south bound on route 4. The vehicle then made a U- Turn at south bound route 4 and 275 East and entered 275 East from route 4. The pursuit then continued on 275 east with light traffic. Speeds varied between 100-110 MPH. The vehicle then took the Mosteller Road exit from 275 East. At the bottom of the exit ramp, the vehicle ran the red light at Mosteller Road and the 275 East exit ramp with no traffic present. The pursuit continued south bound on Mosteller Road. The pursuit was then terminated south bound on Mosteller Road just south of Kemper Road due to speeds being over 100 MPH.

A short time later, Hamilton County units got into pursuit with the vehicle. Please refer to officer Oeters narrative for details of his communications with Lockland PD.

There were no adverse weather conditions during the pursuit with lighted roadways.

This concludes my involvement in this case.



Supporting Narrative

Printed on April 2, 2025

## Supporting Report By Andrew Oeters, 04/01/25 05:06

Case #2025001104 Typed By Andrew Oeters

On 03/31/25, I contacted Evendale PD to see if they had apprehended any of the other occupants of the vehicle. However, the Officer I spoke to was not able to see that information. She informed me that Det. Trame had been assigned the case. She provided me with his email address.

On 04/01/25, I contacted Det. Trame to see if they had any suspect information.

I request this case back for follow-up.

Printed on April 2, 2025



Flock\_image\_1



Printed on April 2, 2025



Flock\_image\_2

Printed on April 2, 2025



Flock\_image\_3


Printed on April 2, 2025




Flock\_image\_4



Printed on April 2, 2025



Flock\_image\_5





# Wyoming Police Department Daily Log Report

Wyoming 600 Grove Ave Wyoming, OH 45215 513 821 0141


Print Date: March 19, 2025

Daily Log Number	Date	Location
505672 03/19/2025 02:44 AM Evendale Dr & Glendale Milford Rd		Evendale Dr & Glendale Milford Rd
Event Type		Description
Assist Other Agency		Susp Person/Veh (Field Initiat
Narrative		

## Daily Activity Narrative

Assist Lockland PD and neighboring agencies with subject on 75 North. Wyoming officers responded to 75 North to assist with a subject located walking on highway in close proximity to where subjects were seen fleeing from a stolen vehicle. Wyoming officers assisted with life saving measures to a subject with multiple gunshot wounds due to a critical officer involved incident and provided traffic control on the highway for the duration of the scene. See Lockland and Evendale reports for further details.

Officer	Officer Badge
Warmack, Ryon	1364



3639 E. Kemper Road Sharonville, OH 45241

Phone: 513 563 1147



Incident Number: Print Date: March 19, 2025

NON CRIMINAL INCIDENT TYPES

Incident Type

Assist other Agency

INCIDENT INFORMATION

Occurred 02:44:00AM Wed 03/19/2025 On/From

**Occurred** 03/19/2025 05:00:00AM Wed To

Reported <u>On</u>

03/19/2025 02:44:00AM

<u>Color</u>

BLU

**Business Name** 

**Incident Address** 

Evendale Dr & Glendale Milford Rd, Cincinnati, OH, United States

VEHICLE #1

Plate Number <u>VIN</u> <u>Make</u> <u>Model</u> <u>Year</u> JGD3144 HYUN **ELANTRA** 2018 5NPD74LFXJH347537

**INVOLVED OFFICERS** 

Officer Type Officer Name **Division** 

Responding Officer Otte, Danny Assisting Officer Ashcraft, Cody

Narrative by: Dye, Kevin

Date & Time **Narrative Description** Entered by Status Reviewed by Last Edit Date

03/19/2025 02:44 AM Dye, Kevin Open 03/19/2025 07:20 AM

Assist Evendale and Lockland PD with shooting. Evendale PD handled.

Narrative by: Dye, Kevin

Date & Time **Narrative Description** Entered by Status Reviewed by **Last Edit Date** 03/19/2025 07:14 Incident Dye, Kevin Open 03/19/2025 07:17

#### 03/19/25 (Wednesday)

At approximately 2:26 this morning, West Chester units were in pursuit of a reported stolen vehicle (blue Hyundai Elentra OH plate JGD3144) and chased it into our jurisdiction to the area of Mosteller and Sharon before calling off their pursuit. Otte was parked in the Shaheen's Uniform lot when he observed the suspect vehicle, at the intersection of Sharon and Mosteller. Otte attempted to traffic stop the vehicle but terminated his effort to stop it when the vehicle turned south onto Medallion Dr. into Evendale and continued on. A few minutes later, Evendale units located the suspect vehicle crashed out at the dead end of Evendale Dr. near GE. Glendale P.O. Barnell responded to the area and called out that he saw a subject running into the tree line at Glendale Milford and Aviation Way. Sharonville units, along with several other agencies, assisted with a perimeter around the GE area at Aviation Way and Glendale Milford due to Evendale's belief that up to four subjects may have fled the wrecked vehicle due to all four doors being opened. One black male subject was located and detained near the crash site. The K-9 search of the area did not find any other suspects. Evendale units identified the detained subject and released him after he was complaining of breathing issues and transported by Evendale EMS to Bethesda North Hospital.

At approximately 02:46 hrs, a Lockland unit was coming up N/B 75 from their jurisdiction to assist when he observed a black male walking S/B on 75 near the 14.0 mile post. The Lockland unit was heard on the radio advising that the subject was refusing his commands to stop and kept moving towards the Lockland unit with something in his hands. Lockland called for assistance and a couple of minutes later approximately five shots were heard at the search perimeter before the Lockland unit called out on the radio that shots were fired. Otte and Ashcraft were enroute to the Lockland unit when he called for assistance but not on scene until soon after the shooting (Ashcraft and Otte did not witness the shooting). Ashcraft called out on the radio that CPR was in progress while Otte used items from his cruiser's IFAK bag to render aid to the shot subject. Later during a debrief, they advised the subject was shot in the leg and chest. Shooting subject was pronounced dead at the scene by responding medics. Ashcraft advised that Lockland and Evendale decided that BCI should be called in to investigation the officer-involved shooting. This was the extent of Sharonville's involvement in the incident.

> Page 1 of 8 3/19/2025

3639 E. Kemper Road

Sharonville, OH 45241

Phone: 513 563 1147



Incident Number: Print Date: March 19, 2025

Narrative by: Otte, Danny

Date & TimeNarrative DescriptionEntered byStatusReviewed byLast Edit Date03/19/2025 07:19IncidentOtte, DannyOpen03/19/2025 07:19

On 3-19-2025 at 0244 hours, Evendale PD located a blue Hyundai Elantra bearing OH- JGD3144 that was reported as stolen out of Cincinnati PD. This vehicle fled earlier from West Chester and Sharonville PD. The vehicle was located at Glendale-Milford Rd and Aviation Way intersection. While on scene, stated he had a subject walking N/B on IR-75 near the 14.0 MM. advised the subject was not complying with commands and had something in his hands. He then asked for responding officers to "step it up" to assist due to the subject approaching him and had the male at gun point. At this time, I left the above intersection and started responding to his location when the stated "shots fired" over the radio.

Once I arrived on scene, I approached the male subject that was lying on the ground who was unresponsive. Other responding officers started cutting the male clothes off to attempt to locate any injuries. We located a GSW to the male's chest and left leg. We placed a chest seal over the GSW and I applied a tourniquet to the male's left leg. CPD officer initiated CPR until EMS arrived on scene. Once EMS arrived on scene, EMS handled from this point on

While on scene, I located several shell casings on the ground. I notified the SGT deputy on scene of the findings. The casings were then marked by the SGT deputy. This concludes my involvement at the scene.

INCIDENT DISPATCHER REMARKS
03/19/2025 02:44:076D175LR [1] OUT W/ STOLEN
03/19/2025 02:44:246D175LR [2] Incident linked to [HCL] [SPDL-0319250100]
03/19/2025 02:44:366D175LR [3] 4E32 BELIEVE VEH IS UNOCC APPEARS SUBJ GOT OUT OF THE VEH [Shared]
03/19/2025 02:44:466D175LR [4] [Query] 4E32, BOLO: JGD3144,OH [Shared]
03/19/2025 02:44:466D175LR [5] [Query] 4E32, RCIC VEHICLE: JGD3144,OH,PC [Shared]
03/19/2025 02:45:076D175LR [6] 4E32 CHKS OK WILL ADV ON A K9 [Shared]
03/19/2025 02:46:266D175LR [7] 7K31 SB INTO THE WOODS MB GRY SWEATSHIRT,BLK SWEATPANT [Shared]
03/19/2025 02:46:306D175LR [8] 7K31 WB THRU CREEK [Shared]
03/19/2025 02:46:506D175LR [9] 7K31 CM HAD A HAND ON THE MALE RAN AWAY [Shared]
03/19/2025 02:47:026D175LR [10] 4E32 VEH IS CLEARED [Shared]
03/19/2025 02:47:226D175LR [11] Secondary Location for 7K31: ON GLENDALE MILFORD AT I75, 1935 GLENDALE MILFORD RD, OH 45215. [Shared]
03/19/2025 02:48:086D175LR [12] 7K31 LOST VISUAL M/B GRY SWEATSHIRT,BLU OR BLK SWEATPANTS ABOUT 510/200 [Shared]
03/19/2025 02:48:276D175LR [13] 4E32 ALL FOUR DOORS OPEN POSS THREE SUBJS FLED VEH [Shared]
03/19/2025 02:48:396D175LR [14] GOING BACK UP TWRDS AVIATION [Shared]
03/19/2025 02:48:446D175LR [15] FOOT PURSUIT [Shared]
03/19/2025 02:48:546D175LR [16] WILL BE IN THE TREE LINE [Shared]
03/19/2025 02:49:146D175LR [17] ONE A GP [Shared]
03/19/2025 02:49:176D175LR [18] HAVE UNITS COMING [Shared]
03/19/2025 02:49:316D175LR [19] HAVE ANOTHER UNIT WITH ME [Shared]
03/19/2025 02:49:506D161SF [20] BCAST ON EAST FOR 1 AT GP [Shared]
03/19/2025 02:49:586D175LR [21] Secondary Location for AVIATION WY / GLENDALE MILFORD RD, AVIATION WY / GLENDALE MILFORD RD, EVENDALE, OH 45215. [Shared]
03/19/2025 02:50:196D175LR [22] 9W42 WILL HAVE ONE IN CUSTODY BY GE [Shared]
03/19/2025 02:50:266D175LR [23] Secondary Location for 4S85: AVIATION WY / GLENDALE MILFORD RD, AVIATION WY / GLENDALE MILFORD RD,EVENDALE, OH 45215. [Shared]
03/19/2025 02:50:406D175LR [24] ONE IN CUSTODY [Shared]
03/19/2025 02:51:026D175LR [25] Secondary Location for 9Q31: GLENDALE MILFORD RD / AVIATION WY, GLENDALE MILFORD RD / AVIATION WY,EVENDALE, OH 45215. [Shared]
03/19/2025 02:51:106S18TK [26] ****WCHE NOTIFIED - DIDN'T HAVE ANY ADDITIONAL CHARGES - ONLY PURSUED BASED ON IT BEING A FLOCK
HIT STOLEN**** [Shared]         Page 2 of 8         3/19/2025

Phone: 513 563 1147



Incident Number:

Print Date: March 19, 2025

#### INCIDENT DISPATCHER REMARKS (continued)

03/19/2025 02:51:346D175LR [28] AW4 ASSIGNED [Shared]

03/19/2025 02:52:136S18TK [29] 4E32 NOTIFY GE SECURITY [Shared]

03/19/2025 02:53:506D152JFHF [30] Secondary Location for AVIATION WY / GLENDALE MILFORD RD, AVIATION WY / GLENDALE MILFORD RD, EVENDALE, OH 45215. [Shared]

03/19/2025 02:53:566S18TK [31] 7K31 SHADOWING K9 AT THE WOODLINE WB TWD 75 [Shared]

03/19/2025 02:54:156S18TK [32] 4S84 ALL 4 DOORS WERE OPEN ON THE VEH - POSSIBLY 3 OR 4 SUBJS STILL OUTSTANDING [Shared]

03/19/2025 02:54:406S18TK [33] 8W32 SECURED 7K31'S CRUISER [Shared]

03/19/2025 02:54:596D161SF [34] GE SECURITY NOTIF [Shared]

03/19/2025 02:56:436D39BS [35] WCHE REQ IF DRIVER IS IDENTIFIED TO CONTACT THEM THEY WILL CHARGE W/FAILURE TO COMPLY, THEY ALSO HAVE A K9 IF NEEDED TO RESP [Shared]

03/19/2025 02:58:486S18TK [36] 7K31 REQ A UNIT ON THE EAST SIDE OF AVIATION DR AT THE TUNNEL OF THE CREEK - 8W32 ENRT [Shared]

03/19/2025 02:59:136S18TK [37] 8W32 Unit 8W32 current position updated to NEUMANN WY / AVIATION WY. [Shared]

03/19/2025 03:00:066S18TK [38] 7K31 Unit 7K31 current position updated to 1 NEUMANN WY(GE PLANT). [Shared]

03/19/2025 03:05:396S18TK [39] 4E32 SUSP IN CUSTODY "CHARLES JACKSON" DOB 7/6/2002 - NOT ADMITTING TO ANYTHING - CLAIMS HE WAS JUST WAITING FOR A RIDE [Shared]

03/19/2025 03:09:156S18TK [40] 4E31 POSS 2 OUTSTANDING [Shared]

03/19/2025 03:09:476S18TK [41] JUST PASSED A SUBJ AT THE 14MM ON FOOT [Shared]

03/19/2025 03:10:066S18TK [42] M/B TAN CARHART WITH BLK PANTS [Shared]

03/19/2025 03:10:246S18TK [43] Secondary Location for 140 N I75, 1400 I75 NB EXWY, EVENDALE, OH 45215. [Shared]

03/19/2025 03:11:116S18TK [44] SUBJ HAS SOMETHING IN HIS HANDS NOT COMPLYING [Shared]

03/19/2025 03:11:236D175LR [45] ACB OFFAST [Shared]

03/19/2025 03:11:296D175LR [46] 1 AT GP [Shared]

03/19/2025 03:11:406S18TK [47] REQ UNITS STEP IT UP SUBJ APPROACHING [Shared]

03/19/2025 03:11:416D152JFHF [48] Secondary Location for 7Y31: 140 N I75, 1400 I75 NB EXWY, EVENDALE, OH 45215. [Shared]

03/19/2025 03:11:456S18TK [49] SHOTS FIRED [Shared]

03/19/2025 03:12:146S18TK [50] Multi-Agency HCF Incident #:

03/19/2025 03:12:19C2CI [51] This incident E has been sent to CINCY\CPD via the CAD2CAD Interface. [Shared]

03/19/2025 03:12:22C2CI [52] Acknowledgement Received from CINCY\CPD

03/19/2025 03:12:276S18TK [53] 9W42 SCENE SECURE [Shared]

03/19/2025 03:12:296D175LR [54] Secondary Location for 9Q32: 140 N I75, 1400 I75 NB EXWY,EVENDALE,OH 45215 [Shared]

03/19/2025 03:12:296D175LR [55] Backed up with 9Q32 [Shared]

03/19/2025 03:12:30C2CI [56] Unit - 3336, status change to STATUS\_DISPATCHED by Remote CAD at 03/19/2025 03:12:29 Post/Location = 1400 N 175 [N 175 at 14.0 - EVENDALE] [Shared]

03/19/2025 03:12:30C2CI [57] Unit - 3348, status change to STATUS\_DISPATCHED by Remote CAD at 03/19/2025 03:12:30 Post/Location = 1400 N 175 [N 175 at 14.0 - EVENDALE] [Shared]

03/19/2025 03:12:356S18TK [58] 9W42 SUBJ IN CUSTODY [Shared]

03/19/2025 03:12:45C2CI [59] Unit - 3334, status change to STATUS\_DISPATCHED by Remote CAD at 03/19/2025 03:12:44 Post/Location = D3 [Shared]

03/19/2025 03:12:52C2CI [60] Unit - 4361, status change to STATUS\_DISPATCHED by Remote CAD at 03/19/2025 03:12:51 Post/Location = D4 [Shared]

03/19/2025 03:13:066D175LR [61] Secondary Location for 7R32: 140 N I75, 1400 I75 NB EXWY,EVENDALE,OH 45215 [Shared]

03/19/2025 03:13:066D175LR [62] Backed up with 7R32 [Shared]

03/19/2025 03:13:06C2CI [63] Unit - 3324, status change to STATUS\_DISPATCHED by Remote CAD at 03/19/2025 03:13:06 Post/Location = D3 Page 3 of 8

Phone: 513 563 1147



Print Date: March 19, 2025

Incident Number:

#### INCIDENT DISPATCHER REMARKS (continued)

03/19/2025 03:13:07C2CI [64] Unit - 3328, status change to STATUS\_DISPATCHED by Remote CAD at 03/19/2025 03:13:06 Post/Location = D3 [Shared]

03/19/2025 03:13:07C2CI [65] Unit - 3338, status change to STATUS\_DISPATCHED by Remote CAD at 03/19/2025 03:13:06 Post/Location = D3 [Shared]

03/19/2025 03:13:116D175LR [66] Secondary Location for 7Y32: 140 N I75, 1400 I75 NB EXWY,EVENDALE,OH 45215 [Shared]

03/19/2025 03:13:126D175LR [67] Backed up with 7Y32 [Shared]

03/19/2025 03:13:18C2CI [68] Unit - 8118, status change to STATUS\_DISPATCHED by Remote CAD at 03/19/2025 03:13:18 Post/Location = City Wide [Shared]

03/19/2025 03:13:186S18TK [69] 7Y32 SHEPHERD LANE [Shared]

03/19/2025 03:13:266D175LR [70] Secondary Location for 7Y33: 140 N I75, 1400 I75 NB EXWY,EVENDALE,OH 45215 [Shared]

03/19/2025 03:13:276D175LR [71] Backed up 7Y31 with 7Y33 [Shared]

03/19/2025 03:13:276S18TK [72] 7Y31 ON 75 NOW [Shared]

03/19/2025 03:13:28C2CI [73] Unit - 3356, status change to STATUS\_DISPATCHED by Remote CAD at 03/19/2025 03:13:27 Post/Location = D3 [Shared]

03/19/2025 03:13:28C2CI [74] Unit - 3372, status change to STATUS\_DISPATCHED by Remote CAD at 03/19/2025 03:13:27 Post/Location = D3 [Shared]

03/19/2025 03:13:336S18TK [75] 9Q35 ON SHEPHARD [Shared]

03/19/2025 03:14:006S18TK [76] 9W42 NEED UNIT FROM AVIATION TO 75 [Shared]

03/19/2025 03:14:09C2CI [77] Unit - 4351, status change to STATUS\_DISPATCHED by Remote CAD at 03/19/2025 03:14:08 Post/Location = D4 [Shared]

03/19/2025 03:14:116S18TK [78] AND 9Q31 RESPONDING [Shared]

03/19/2025 03:14:396S18TK [79] 7Y31 M/B WITH GSW TO CHEST [Shared]

03/19/2025 03:14:41C2CI [80] Unit - 4361, status change to STATUS\_ATSCENE by Remote CAD at 03/19/2025 03:14:41 Post/Location = Evendale Dr / Glendale Milford Rd [Shared]

03/19/2025 03:14:48C2CI [81] Unit - 4365, status change to STATUS\_DISPATCHED by Remote CAD at 03/19/2025 03:14:48 Post/Location = D4 [Shared]

03/19/2025 03:15:326S18TK [82] 9Q31 SHUTTING DOWN HIGH SPEED LANE AT SHEPHARD [Shared]

03/19/2025 03:15:366D152JFHF [83] SPOKE TO PAUL FROM ODOT - SENDING CREWS ASAP AND PUTTING UP CLOSURE ON SIGNS [Shared]

03/19/2025 03:15:406S18TK [84] 4S31 CPR IN PROGRESS [Shared]

03/19/2025 03:15:526S18TK [85] REQ CINC SHUT DOWN NB AT SHEPHARD [Shared]

03/19/2025 03:16:166S18TK [86] 4S31 ADV SQU CAN RESPOND SB IN NB LANES IF NEEDED [Shared]

03/19/2025 03:16:206D175LR [87] 7Y31 TOURNIQUET APPLIED [Shared]

03/19/2025 03:16:216D102JM [88] AW2 -- 4E31 REQ ODOT SHUT DOWN AT 13/5 [Shared]

03/19/2025 03:16:306S18TK [89] 7Y31 TOURNIQ APPLIED [Shared]

03/19/2025 03:17:026D140LK [90] ODOT AWARE OF CMT 88 [Shared]

03/19/2025 03:17:066S18TK [91] 4S31 ADV ENGINE CAN GET IN FROM SHEPHARD [Shared]

03/19/2025 03:17:306D152JFHF [92] D40 CLEAR OF ALL [Shared]

03/19/2025 03:17:37C2CI [93] Unit - 3336, status change to STATUS\_AVAILABLE by Remote CAD at 03/19/2025 03:17:36 Post/Location = 1400 N I75 [N I75 at 14.0 - EVENDALE] [Shared]

03/19/2025 03:18:396D175LR [94] Secondary Location for 9E88: 140 N I75, 1400 I75 NB EXWY,EVENDALE,OH 45215 [Shared]

03/19/2025 03:18:396D175LR [95] Backed up with 9E88 [Shared]

03/19/2025 03:19:546S18TK [96] 8W32 LINC HEIGHTS NEIGHBORHOOD WATCH ATTEMPTING TO GET ON SCENE AT THE 13/9 NB [Shared]

03/19/2025 03:20:116S18TK [97] Secondary Location for 8W32: 139 N I75, 1309 I75 NB EXWY, EVENDALE, OH 45215. [Shared]

Phone: 513 563 1147



Incident Number: Print Date: March 19, 2025

#### INCIDENT DISPATCHER REMARKS (continued)

03/19/2025 03:20:286D175LR [99] Backed up 9E88 with 9A89 [Shared]

03/19/2025 03:20:35C2CI [100] Unit - 3328, status change to STATUS\_RESPONDING by Remote CAD at 03/19/2025 03:20:34 Post/Location = D3 [Shared]

03/19/2025 03:20:35C2CI [101] Unit - 3328, status change to STATUS\_ATSCENE by Remote CAD at 03/19/2025 03:20:34 Post/Location = Evendale Dr / Glendale Milford Rd [Shared]

03/19/2025 03:20:40C2CI [102] Unit - 3338, status change to STATUS\_ATSCENE by Remote CAD at 03/19/2025 03:20:39 Post/Location = Evendale Dr / Glendale Milford Rd [Shared]

03/19/2025 03:20:41C2CI [103] Unit - 4353, status change to STATUS\_DISPATCHED by Remote CAD at 03/19/2025 03:20:41 Post/Location = D4 [Shared]

03/19/2025 03:20:43C2CI [104] [97] Secondary Location for 3328: N I75 at 13.9 - EVENDALE, 1309 N I75,EVENDALE,OH 45215 [Shared]

03/19/2025 03:20:49C2CI [105] Unit - 8115, status change to STATUS\_DISPATCHED by Remote CAD at 03/19/2025 03:20:49 Post/Location = 3561 COLUMBIA PKWY [Shared]

03/19/2025 03:21:196D152JFHF [106] D40 REQ RECALL FOR PERSONNEL - DONE [Shared]

03/19/2025 03:21:306D152JFHF [107] [HCF] has closed their incident

03/19/2025 03:21:31C2CI [108] [100] Secondary Location for 3356: N I75 at 13.9 - EVENDALE, 1309 N I75, EVENDALE, OH 45215 [Shared]

03/19/2025 03:21:496S18TK [109] \*\*\*\*HIGHWAY SHUT DOWN NORTHBOUND FROM SHEPHARD TO GLENDALE MILFORD\*\*\*\*\* [Shared]

03/19/2025 03:22:35C2CI [110] Unit - 4365, status change to STATUS\_ATSCENE by Remote CAD at 03/19/2025 03:22:34 Post/Location = Evendale Dr / Glendale Milford Rd [Shared]

03/19/2025 03:23:42C2CI [111] Unit - 4353, status change to STATUS\_ATSCENE by Remote CAD at 03/19/2025 03:23:42 Post/Location = Evendale Dr / Glendale Milford Rd [Shared]

03/19/2025 03:24:026D178IM [112] [Rotation Request Comment] PD REQ FOR NICKS TOWING - BLU HYUNDAI ELANTRA JGD3144 -RECOVERED STOLEN VEH \*NICKS ER\* [Shared]

03/19/2025 03:24:146D175LR [113] Backed up 8W31 with 4S84 [Shared]

03/19/2025 03:25:07C2CI [114] Unit - 3324, status change to STATUS\_ATSCENE by Remote CAD at 03/19/2025 03:25:06 Post/Location = Evendale Dr / Glendale Milford Rd [Shared]

03/19/2025 03:25:076D175LR [115] [Notification] [HCL]-4S84 REQ ADTNL SQD RESP TO EVENDALE/GLENDALE MILFORD TO CHK OUT MALE DETAINEE [Shared]

03/19/2025 03:25:43C2CI [116] [109] 4351 N I75 AT EXIT 13 SHUT DOWN [Shared]

03/19/2025 03:26:106D175LR [117] Backed up 9E88 with 9E87 [Shared]

03/19/2025 03:26:116D152JFHF [118] M40 CLEAR ON CMT 115 - WILL ADVISE [Shared]

03/19/2025 03:27:046D152JFHF [119] Secondary Location for M40: EVENDALE DR / GLENDALE MILFORD RD, EVENDALE DR / GLENDALE MILFORD RD, EVENDALE, OH 45215. [Shared]

03/19/2025 03:27:34C2CI [120] Unit - 8118, status change to STATUS\_ATSCENE by Remote CAD at 03/19/2025 03:27:34 Post/Location = Evendale Dr / Glendale Milford Rd [Shared]

03/19/2025 03:27:566D152JFHF [121] M40 ENRT TO EVENDALE/GLENDALE MILFORD [Shared]

03/19/2025 03:28:06C2CI [122] Unit - 3334, status change to STATUS\_ATSCENE by Remote CAD at 03/19/2025 03:28:06 Post/Location = Evendale Dr / Glendale Milford Rd [Shared]

03/19/2025 03:28:13C2CI [123] Unit - 3372, status change to STATUS\_ATSCENE by Remote CAD at 03/19/2025 03:28:13 Post/Location = Evendale Dr / Glendale Milford Rd [Shared]

03/19/2025 03:29:116S18TK [124] 4S84 Unit 4S84 current position updated to GLENDALE MILFORD RD / EVENDALE DR. [Shared]

03/19/2025 03:29:196S18TK [125] 4S33 AND ON 75 [Shared]

03/19/2025 03:29:266S18TK [126] 8W31 AND ON 75 [Shared]

03/19/2025 03:29:356S18TK [127] 9Q31 9Q32 AND 9Q35 ON 75 [Shared]

03/19/2025 03:29:516S18TK [128] 7Y32 AND 5C31 ON 75 [Shared]

03/19/2025 03:30:466S18TK [129] 4S33 Unit 4S33 current position updated to 1400 I75 NB EXWY(140 N I75). [Shared]

Page 5 of 8 3/19/2025

Phone: 513 563 1147



Incident Number: Print Date: March 19, 2025

#### INCIDENT DISPATCHER REMARKS (continued)

03/19/2025 03:31:056S18TK [130] Secondary Location for 8W31: 140 N I75, 1400 I75 NB EXWY, EVENDALE, OH 45215. [Shared]

03/19/2025 03:31:056S18TK [131] Secondary Location for 8W32: 140 N I75, 1400 I75 NB EXWY, EVENDALE, OH 45215. [Shared]

03/19/2025 03:31:206S18TK [132] 8W31 Unit 8W31 current position updated to 1400 I75 NB EXWY(140 N I75). [Shared]

03/19/2025 03:31:206S18TK [133] 8W32 Unit 8W32 current position updated to 1400 I75 NB EXWY(140 N I75). [Shared]

03/19/2025 03:32:016S18TK [134] 9Q31 Unit 9Q31 current position updated to 1400 I75 NB EXWY(140 N I75). [Shared]

03/19/2025 03:32:016S18TK [135] 9Q32 Unit 9Q32 current position updated to 1400 I75 NB EXWY(140 N I75). [Shared]

03/19/2025 03:32:016S18TK [136] 9Q35 Unit 9Q35 current position updated to 1400 I75 NB EXWY(140 N I75). [Shared]

03/19/2025 03:32:016S18TK [137] 7Y32 Unit 7Y32 current position updated to 1400 I75 NB EXWY(140 N I75). [Shared]

03/19/2025 03:32:016S18TK [138] 5C31 Unit 5C31 current position updated to 1400 I75 NB EXWY(140 N I75), [Shared]

03/19/2025 03:34:59C2CI [139] Unit - 4300, status change to STATUS\_DISPATCHED by Remote CAD at 03/19/2025 03:34:58 Post/Location = Evendale Dr / Glendale Milford Rd [Shared]

03/19/2025 03:34:59C2CI [140] Unit - 4300, status change to STATUS\_RESPONDING by Remote CAD at 03/19/2025 03:34:58 Post/Location = Evendale Dr / Glendale Milford Rd [Shared]

03/19/2025 03:34:59C2CI [141] Unit - 4300, status change to STATUS\_ATSCENE by Remote CAD at 03/19/2025 03:34:58 Post/Location = Evendale Dr / Glendale Milford Rd [Shared]

03/19/2025 03:36:406S18TK [142] 9A89 CITY OF CINC HAS HIGHWAY SHUT DOWN IN LOCKLAND - NEED RAMP SHUT DOWN TO NB [Shared]

03/19/2025 03:37:016S18TK [143] BETWEEN EXIT 13 AND 14 VEHS BEING REROUTED TO GET THEM OFF THE HIGHWAY [Shared]

03/19/2025 03:37:296D178IM [144] STOLEN VEH CONF BY OD ALLEN CINCINNATI ECC [Shared]

03/19/2025 03:38:556S18TK [145] 4365 AND 4351 VEHS ARE MOVING TO BE REROUTED - SEDANS AND SEMIS [Shared]

03/19/2025 03:39:086S18TK [146] SHEPHARD LN TO 75 NB IS BLOCKED [Shared]

03/19/2025 03:42:42C2CI [147] Unit - 4351, status change to STATUS\_RESPONDING by Remote CAD at 03/19/2025 03:42:42 Post/Location = D4 [Shared]

03/19/2025 03:42:42C2CI [148] Unit - 4351, status change to STATUS\_ATSCENE by Remote CAD at 03/19/2025 03:42:42 Post/Location = Evendale Dr / Glendale Milford Rd [Shared]

03/19/2025 03:43:016D166MS [149] JEANINE W/ LOCAL 12 "513-763-5469 " REQ P/S WHEN ABLE [Shared]

03/19/2025 03:44:056D152JFHF [150] M40 TRNS TO BNOR W/ DETAINEE FROM EVENDALE/GLENDALE MILFORD RD [Shared]

03/19/2025 03:44:596S18TK [151] 7Y31 NEED ADTL UNITS TO AVAITION WAY FOR LARGE CROWDS NEAR THE FENCELINE [Shared]

03/19/2025 03:45:386S18TK [152] REQ CALL GE SECURITY TO HAVE THEM SHUT DOWN THE AREA AS MUCH AS POSSIBLE [Shared]

03/19/2025 03:46:126D161SF [153] GE SEC NOTIF [Shared]

03/19/2025 03:46:446S18TK [154] 4300 WILL BE SPEAKING WITH HCSO LT SHORTLY [Shared]

03/19/2025 03:47:046S18TK [155] 4E32 REQ AVIATION SHUT DOWN BETWEEN GLEN MILF AND SHEPHERD [Shared]

03/19/2025 03:47:306D161SF [156] PER GE SEC -- ONLY HAVE 1 UNIT THEY'RE ABLE TO SEND [Shared]

03/19/2025 03:47:356S18TK [157] 4E33 ENRT TO SHEPHARD AND AVIATION [Shared]

03/19/2025 03:48:326S18TK [158] 4E31 Unit 4E31 current position updated to SHEPHERD AV / AVIATION WY. [Shared]

03/19/2025 03:51:096S18TK [159] 4E32 \*\*\*\*\*MEDIA STAGING AT TOP OF EXIT RAMP FROM GLENDALE MILFORD TO NB 75\*\*\*\*\*\* [Shared]

03/19/2025 03:51:586D175LR [160] [HCL] has closed their incider

03/19/2025 03:53:466S18TK [161] 4365 HIGHWAY IS CLEARED BETWEEN EXIT 13 AND EXIT 14 NB [Shared]

03/19/2025 03:54:086S18TK [162] 9Q31 Unit 9Q31 current position updated to GLENDALE MILFORD RD / AVIATION WY. [Shared]

03/19/2025 03:54:09C2CI [163] Unit - 4353, status change to STATUS\_AVAILABLE by Remote CAD at 03/19/2025 03:54:08 Post/Location = Evendale Dr / Glendale Milford Rd [Shared]

03/19/2025 03:59:476S18TK [164] 9E81 WILL BE SB IN THE NB LANES FROM GLENDALE MILF [Shared]

03/19/2025 04:05:256D160BS [165] 9E88 REQ NOTIF ODOT REF CLOSURE - ODOT ADV ALREADY BLOCKING NB 75 @ 12/7 - DIVERTING TRAFFIC TO AVIATION/SHEPHERD - 9E88 ADVS [Shared]

Page 6 of 8 3/19/2025

Phone: 513 563 1147



Print Date: March 19, 2025

Incident Number:

#### INCIDENT DISPATCHER REMARKS (continued)

03/19/2025 04:06:03C2CI [166] Unit - 8118, status change to STATUS\_AVAILABLE by Remote CAD at 03/19/2025 04:06:02 Post/Location = Evendale Dr / Glendale Milford Rd [Shared]

03/19/2025 04:10:236S18TK [167] 9E81 HCSO UNITS GOING AVL AND SWITCHING BACK TO PRIMARY [Shared]

03/19/2025 04:11:28C2CI [168] Unit - 3356, status change to STATUS\_AVAILABLE by Remote CAD at 03/19/2025 04:11:28 Post/Location = D3 [Shared]

03/19/2025 04:12:376D178IM [169] (EVEN UNIT REQ PHONE # FOR ODOT AFTER HRS TO COORDINATE EXTRA TKS AND PLACING OF EXTRA CONES FOR BCI INVESTIGATION) [Shared]

03/19/2025 04:15:20C2CI [170] Unit - 8115, status change to STATUS\_AVAILABLE by Remote CAD at 03/19/2025 04:15:19 Post/Location = 3561 COLUMBIA PKWY [Shared]

03/19/2025 04:15:22C2CI [171] Unit - 3328, status change to STATUS\_AVAILABLE by Remote CAD at 03/19/2025 04:15:21 Post/Location = 1309 N I75 [N I75 at 13.9 - EVENDALE] [Shared]

03/19/2025 04:15:22C2CI [172] [166] TRAFFIC CONTROL. [Shared]

03/19/2025 04:19:10C2CI [173] Unit - 3372, status change to STATUS\_AVAILABLE by Remote CAD at 03/19/2025 04:19:10 Post/Location = Evendale Dr / Glendale Milford Rd [Shared]

03/19/2025 04:19:406S18TK [174] 4300 2 UNITS AT SHEPHERD TO NB 75 [Shared]

03/19/2025 04:20:20C2CI [175] Unit - 3338, status change to STATUS\_AVAILABLE by Remote CAD at 03/19/2025 04:20:19 Post/Location = Evendale Dr / Glendale Milford Rd [Shared]

03/19/2025 04:21:016D175LR [176] 4E33 Unit 4E33 current position updated to AVIATION WY / SHEPHERD AV. [Shared]

03/19/2025 04:21:216D175LR [177] Secondary Location for 4E33: AVIATION WY / SHEPHERD AV, AVIATION WY / SHEPHERD AV, EVENDALE, OH 45215. [Shared]

03/19/2025 04:21:42C2CI [178] Unit - 4361, status change to STATUS\_AVAILABLE by Remote CAD at 03/19/2025 04:21:41 Post/Location = Evendale Dr / Glendale Milford Rd [Shared]

03/19/2025 04:22:556D175LR [179] Secondary Location for 8W32: AVIATION WY / SHEPHERD AV, AVIATION WY / SHEPHERD AV, EVENDALE, OH 45215. [Shared]

03/19/2025 04:23:236D175LR [180] Secondary Location for 7Y32: RAMP SHEPHERD TO N I75 (EVEN), SHEPHERD AV TO I75 NB ACCS RAMP, EVENDALE, OH 45215. [Shared]

03/19/2025 04:23:236D175LR [181] Secondary Location for 8W32: RAMP SHEPHERD TO N I75 (EVEN), SHEPHERD AV TO I75 NB ACCS RAMP, EVENDALE, OH 45215. [Shared]

03/19/2025 04:23:596D175LR [182] 7Y32 AT RAMP SHEPHERD LANE TO N I75, WILL NEED ANOTHER CAR, THERE IS CURRENTLY TWO CITY UNITS W/FLARES AND CARS ARE STILL TRYING TO BYPASS [Shared]

03/19/2025 04:24:116D175LR [183] 8W32 RESPONDING TO RELIEVE ADTL CITY CAR AND BACK 7Y32 [Shared]

03/19/2025 04:26:50C2CI [184] Unit - 4351, status change to STATUS\_AVAILABLE by Remote CAD at 03/19/2025 04:26:49 Post/Location = Evendale Dr / Glendale Milford Rd [Shared]

03/19/2025 04:27:24C2CI [185] Unit - 3324, status change to STATUS\_AVAILABLE by Remote CAD at 03/19/2025 04:27:23 Post/Location = Evendale Dr / Glendale Milford Rd [Shared]

03/19/2025 04:28:16C2CI [186] Unit - 4300, status change to STATUS\_AVAILABLE by Remote CAD at 03/19/2025 04:28:16 Post/Location = Evendale Dr / Glendale Milford Rd [Shared]

03/19/2025 04:30:31C2CI [187] Unit - 4365, status change to STATUS\_AVAILABLE by Remote CAD at 03/19/2025 04:30:31 Post/Location = Evendale Dr / Glendale Milford Rd [Shared]

03/19/2025 04:30:44C2CI [188] Unit - 3348, status change to STATUS\_AVAILABLE by Remote CAD at 03/19/2025 04:30:43 Post/Location = 1400 N I75 [N I75 at 14.0 - EVENDALE] [Shared]

03/19/2025 04:31:166S18TK [189] (ODOT/ARTIMIS AWARE OF ALL) [Shared]

03/19/2025 04:42:106D152JFHF [190] [HCF] has closed their incident [EVEF-0319250032]

03/19/2025 04:53:52C2CI [191] Unit - 3334, status change to STATUS\_AVAILABLE by Remote CAD at 03/19/2025 04:53:52 Post/Location = Evendale Dr / Glendale Milford Rd [Shared]

03/19/2025 04:53:53C2CI [192] Incident was closed/canceled by , Cancel Reason: Disposition: AST: Assist [Shared]

03/19/2025 06:16:156D1650C [193] JACKAM LUCKA WITH WLWT 513-846-7242 IS REQ OIC P/S,, HAD ATT TO CALL LOCK PD AND WAS ADV LOCK

**Sharonville Police Department** 

3639 E. Kemper Road

Sharonville, OH 45241

Phone: 513 563 1147




Incident Number: Print Date: March 19, 2025

#### INCIDENT DISPATCHER REMARKS (continued)

03/19/2025 07:27:476D92TH [194] AW-4: EXPECTING TO OPEN NB I75 SOON .. WILL ADVISE [Shared]

03/19/2025 07:36:566D92TH [195] AW-4: RE-OPENING I75 .. WORKING WITH ODOT TO CLEAR BLOCKADES [Shared]

Page 8 of 8 3/19/2025



10500 Reading Rd

Cincinnati, OH 45241

Phone: 513-563-2249



Incident Number: 202500000096 Print Date: April 7, 2025

IBR/UCR OFFENSES		
<u>Offense</u>	Section Number	A/C
Felonious Assault	2903.11	С

CASE CLEARANCE STATUS		
Case Clearances	<u>Clearance Date</u>	<u>Cleared By</u>
I - Investigation Pending	Invalid date	

INCIDENT INFOR	IOITAM	N								
Occurred On/From	Wed	03/19/2025	03:09:00AM	Occurred To	Wed	03/19/2025	03:11:00AM	Reported On	03/19/2025	12:00:00PM
<u>Business Name</u>				Incident Add	<u>lress</u>					
		1309 I-75 NB EXWY, EVENDALE, OH 45215								

ASSOCIA	ASSOCIATED PERSONS							
<u>Type</u>	<u>Juv</u>	Name(Last,First,Ml)	<u>Date of</u> <u>Birth</u>	<u>Age</u>	<u>Sex</u>	<u>Cell Phone</u> <u>#</u>	<u>Work Phone</u> <u>#</u>	Other Phone #
Suspect	N	Munyarutete,Samuel 10240 PANOLA DR, WOODLAWN, OH 45215	01/01/1977	48	М	N/A	N/A	N/A
Victim	N	Police Officer,Lockland 101 N Cooper Ave, Cincinnati, OH 45215, United States	01/01/2000	25	U	N/A	N/A	N/A

INVOLVED OFFICERS		
Officer Type	Officer Name	<u>Division</u>
Responding Officer	Schramm, Andrew	
Assisting Officer	McKinney, Sean	4E91

Narrative by: McKinney, Se	ean				
Date & Time	Narrative Description	Entered by	<u>Status</u>	Reviewed by	<u>Last Edit Date</u>
03/19/2025 12:00 PM		McKinney. Sean	Open		03/25/2025 12:47 PM

On listed date and time, suspect Samual Munyarutete knowingly attempted to cause serious physical harm to a Lockland Police Officer. The Ohio Bureau of Criminal Investigation was subsequently called to the scene to conduct an officer involved shooting investigation.

**Evendale Police Department** 

10500 Reading Rd

Cincinnati, OH 45241

Phone: 513-563-2249



Incident Number: 202500000096 Print Date: April 7, 2025

Narrative by: McKinney, Sean

Date & TimeNarrative DescriptionEntered byStatusReviewed byLast Edit Date03/26/2025 11:01Follow-up NarrativeMcKinney, SeanOpen03/27/2025 09:46

On Wednesday, March 19, 2025 at approximately 0309 hours, officers responded to the area of the 13.9-mile post of northbound IR-75 for a Lockland police officer needing assistance. Evendale Officer Andrew Schramm arrived on scene shortly thereafter and learned that a subject, later identified as Samuel Munyarutete, was deceased on the right berm after an encounter with the Lockland police officer. The Lockland officer was no longer at the scene and had already been transported to his respective police station. Upon learning the initial details of the incident, Officer Schramm notified multiple Evendale officers and requested assistance with the investigation. These notifications included:

**Evendale Police Chief Tim Holloway** 

**Evenale Assistant Police Chief Sean McKinney** 

**Evendale Sergeant Pete Faillace** 

**Evendale Sergeant Tyler Trame** 

Evendale Police Officer Kevin Akers

Evendale Police Officer Rick Vonderhaar

Evendale Police Officer Joel Ward

Upon arrival, the above officers assisted with traffic posts and crime scene security. The Ohio Bureau of Criminal Investigation (BCI) was requested by Lockland Police Department to respond to the scene to conduct an independent Officer-Involved Critical Incident investigation. Representatives from the Hamilton County Prosecutor's Office, as well as Chief Coroner Investigator Maria Stewart, also responded to the scene to assess the incident. Upon completion of the crime scene being processed by Ohio BCI, the decedent's body was transported to the Hamilton County Coroner's Office and the scene was cleared.